

## Northern Guanacaste Cultural Tourist Guide

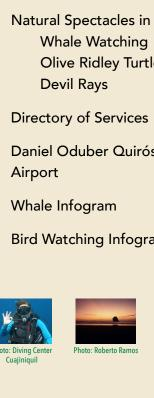
## **Contents**

10 things every tourist should see and do northern Guanacaste	in 3
Introduction	4
Cantons of Northern Guanacaste Tours and Activities of Bagaces Tours and Activities of Cañas Tours and Activities of Carrillo Tours and Activities of La Cruz Tours and Activities of Liberia	10
Tourist-cultural map of Northern Guanacas	
	12
Activities schedule	14
Handicrafts with Identity	16
Cultural Heritage	17
Gastronomy	22
Landmark buildings of Liberia	24
Landmark buildings of Carrillo	27
Landmark buildings of La Cruz	28
Landmark buildings of Cañas	29
Landmark buildings of Bagaces	30
People and Cultural Groups	32
Beaches in Northern Guanacaste La Cruz Beaches Liberia Beaches Carrillo Beaches	37 38 43 44

Cover photo credits:







Papagayo Tourism Pole (PTGP)	46
Map of Papagayo	48
Hotels in Papagayo	50
Marina Papagayo	56
Rural Tourism	58
Diving in Northern Guanacaste	62
Snorkeling in Northern Guanacaste	66
Protected Areas Santa Rosa National Park Casona de Santa Rosa Lomas de Barbudal Biological Reserve Miravalles Jorge Manuel Dengo NP Rincón de la Vieja National Park Horizontes Experimental Forest Static Bahía Junquillal National WR Isla Bolaños National Wildlife Refuge Iguanita National Wildlife Refuge Vatural Spectacles in Guanacaste Whale Watching Olive Ridley Turtle Devil Rays	77 78
Directory of Services	94
Daniel Oduber Quirós International Airport Whale Infogram	106
Whale Infogram	108
Bird Watching Infogram	112



Contact with nature in protected wilderness areas.





5

Enjoy yourself at the Tope de Toros, street marimbas and masquerade clowns.

Savor Guanacaste's food and drink.





Go diving and snorkeling.

Enjoy the many beaches and their exciting sunsets.



# *See and do in Northern Guanacaste*



humpback whales, dolphins, turtles,







### Experience rural and community tourism.















Guanacaste is a province located in the northwest of Costa Rica. One of its main characteristics is that, despite being the second-largest region of Costa Rica, it is the least populated. Only 326,953 people live in its extensive area of 10,140 km<sup>2</sup>. The warmth of its people, magical forests, natural parks, picturesque beaches and a cultural richness worth experiencing await you there.

Geographically, Guanacaste can be divided into two parts. The northern and southern cantons, also known as the highlands and the lowlands, La Altura y La Bajura.

#### The Highlands (La Altura)

This area is traditionally associated with the cantons located along the Cordillera de Guanacaste and the Sierra Minera de Tilarán: La Cruz, Liberia, Bagaces, Cañas, Tilarán, Abangares.

#### The Lowlands (La Bajura)

This region is comprised of the cantons located in the Nicoya Peninsula: **Carrillo, Santa Cruz, Nicoya, Hojancha, Nandayure.** 

This Cultural and Tourism Guide to Northern Guanacaste (La Altura) covers the Pacific coast of Costa Rica, from the border with Nicaragua to Punta Cerritos, located 22 km west of the city of Santa Cruz. It includes the cantons of Cañas, Carrillo, La Cruz, Liberia and Bagaces. The cantons of Abangares and Tilarán are included in the Monteverde Cultural and Tourism Guide. Meanwhile, the Southern Guanacaste Cultural and Tourism Guide includes the cantons of Carrillo, Santa Cruz, Nicoya, Hojancha and Nandayure.

Along the Pacific coastline of Guanacaste, there are numerous beaches of exuberant beauty. The coastal landscape is exceptionally varied, with extensive beaches of white, gray, brown and even black sand next to a calm sea tinged with intense blues, beaches that are bathed by the warm water of the Pacific Ocean. This area is home to an important portion of Costa Rica's natural and cultural heritage.

It's no accident that there are a significant number of protected areas that include aquatic, terrestrial, mountainous and coastal ecosystems, in whose territories life develops with exuberance. Likewise, the region holds a rich history, culture and heritage, with cultural expressions that are well worth experiencing, from its wonderful gastronomy to its traditions, music, dance and crafts.

The history of Guanacaste's culture reflects that of Latin America more broadly. Its food, rituals, festivities and handicrafts share a common indigenous past and a history marked by colonial rule, a dynamic that led to important processes of hybridization, cultural exchange and transformation of the local customs, knowledge and, especially, their cultural universe.

This pre-Columbian and colonial influence is reflected in the traditional recipes of Guanacaste, tasty rural dishes based on corn and animal products, which include bizcochos (corn doughnuts with cheese), chorreadas (flour and corn pancakes), corn rice, pozol (corn stew with meat) and moronga (homemade sausage made from pork blood, rice and spices).

#### World Heritage

In this region we find the Guanacaste Conservation Area (ACG), which was declared a World Heritage Site by UNESCO in 1999. It includes Santa **Rosa National Park, Guanacaste National Park, Rincón de la Vieja National Park and Junquillal Bay Wildlife Refuge**, which contain four of the five main ecosystems of the tropics: marine/coastal, dry forest, cloud forest and rainforest, representing the only area in the New World to harbor such a diversity of ecosystems.

#### **Tourist activities**

The incomparable beauty of its landscapes, ranging from tropical dry forest to low montane forest and its warm climate, as well as its abundant nature, have made Guanacaste one of the most popular places for local and international tourism and is one of the most developed regions. This region also offers ideal hilly terrain for **ziplining**, **ATVs**, **mountain biking**, **hiking**, **horseback riding and other adventure activities**, such as water sports, **extreme sports**, **observing biodiversity**, and more.

A boat trip along its irregular coastline allows visitors to enjoy a **beautiful landscape** dotted by a series of surprises such as caverns, islets or the **unexpected sight of dolphins and other marine species such as humpback whales, cat sharks, manta rays, colorful fish and giant turtles**.

#### Waterfalls

The province of Guanacaste is known for its high temperatures and there is nothing more welcome than a refreshing swim in cold waters. In addition to its beaches, the region also has a lot of rivers, waterfalls and much more. One prime example is found in Bagaces: **the Llanos del Cortés waterfalls**, where visitors can swim to the waterfall (with a height of about 19 meters) and sit on the rocks as they relax with natural back massages from the force of the waterfall.

## Introduction







## Introduction









#### **Diving and Snorkeling**

Guanacaste is a wonderful place to dive beneath the waves, whether snorkeling or scuba diving, where you can discover a colorful underwater world with species ranging from the spectacular whale shark to white tip sharks, manta rays, schools of different species, eels, lobsters and the beauty of coral formations.

#### Surf

Guanacaste is internationally recognized as an excellent surfing destination. Its tropical temperatures, warm waters and favorable breezes provide the perfect conditions for year-round surfing on its beaches. **The best months, with the largest waves, come during the country's rainy season**. There are plenty of options for beginners and experienced surfers.

#### Kitesurfing

One of the most frequently visited places in La Cruz are its magnificent beaches, surrounded by the incredible Salinas Bay. These beaches are still unspoiled to this day. They are only used by kitesurfing or kiteboarding enthusiasts who come to enjoy its constant year-round wind. Experts prefer the season between November to May due to the elevated wind speeds.

### Papagayo Tourism Pole

The Papagayo Tourism Pole is an initiative that is active in the cantons of Liberia and Carrillo. It is one of the international model tourism development centers, and includes international hotel chains and a marina. The area encompasses **Culebra Bay, Playa Hermosa and one of the most renowned beaches for domestic tourism, Playas del Coco.** 

#### **Getting into the Culture**

Guanacaste enjoys a wealth of land for livestock and agriculture, which is linked to the production of products such as **corn**, **rice**, **beans**, **citrus**, **melon**, **sugar cane**, **watermelon** and other products. This provides an excellent opportunity for tourists who want to enjoy everything that rural Costa Rica has to offer.

Guanacaste is known for its music, the most common popular art form in the province, in which sabaneros, the cowboys of Guanacaste, play an important role. Musicians play an important role in the local culture; they are respected and esteemed. **Music is a natural ability among the people of Guanacaste**.

Complementing its music, traditional Guanacaste dances have been preserved through time and are the most faithful representation of the social and cultural life of the province of Guanacaste. These dances are heavily influenced by the Andalusian zapateado. Noteworthy examples include El **Punto Guanacasteco, Los Amores de Laco, La Cajeta, La Flor de Caña, El Torito, El Zapateado, El Pavo and La Botijuela**, among others.

The region is also credited with birth of the cheerful "bombas" or "retahílas", improvised poems that enliven the festivities in most Costa Rican towns. They are told to liven up parties and make people laugh. Bombas are rhyming couplets that are frequently a little over the top; they always begin with the word "Bomba" and end with the expression "Uyuyuy Bajura".

In almost every town in Guanacaste, there are buildings called a redondel or plaza de toros (bull ring) where rodeo shows have competitors vie to stay as long as possible on the bull's back. It is practiced by men, youths and sometimes even children.

Costa Rica and, especially, the province of Guanacaste, **welcomes visitors with open arms and make it easy for visitors to interact with its people, customs and traditions**. Visitors are invited to participate in its many festivities and share the joy with the tico people.

#### History

One standout attraction is the **Casona de Santa Rosa**, a historic museum that commemorates our country's defining deed of heroism, on March 20, 1856.

#### Architecture

The region has a diversity of heritage buildings, chief among them the **Casona de Santa Rosa and the White City of Liberia**. The city's historic center earned the name because of the white gravel used in construction.

#### Cuisine

The traditional towns of the region can be discovered in their **sodas**, **small family restaurants or cafés where you can taste the cuisine of Guanacaste**. The communities of Bagaces, Cañas, Carrillo, La Cruz and Liberia are all known for their traditional food and beverages.

**Corn is one of the most important products in Guanacaste**, with many traditional foods and beverages made from the grain. Guanacaste tortillas,

## Introduction









## Introduction











tanelas, tayuyas, tamales, pisques, sweet tamales, corn rice, nacatamales, donuts, biscuits, pozol, atol, chicheme, chicha and pinol, among others.

In the houses there is usually a clay oven, where all kinds of breads are prepared and many foods are baked. **Visitors can find out how to prepare these foods**, such as corn rice, made with white corn, soaked and then ground by hand in the metates (stones in the form of a table where grains are ground with a stone roller). Local beverages include **pinol**, which is made from finely ground white corn that is toasted on a comal.

#### **Rural Tourism**

Rural tourism in Costa Rica offers a close view of nature, cultural heritage and rural customs and traditions. In addition to strengthening the economy, it also helps local communities to preserve their identity, traditions and cultural heritage, preventing emigration and the loss of ancestral customs. It also fosters environmental conservation, minimizing other more aggressive and less sustainable uses of natural resources.

In the family settings that are commonly seen in rural tourism offerings, visitors enjoy personalized attention and deepen their knowledge of rural culture, agricultural traditions and small cottage industries. Delve into rural life in Guanacaste through traditional cuisine, authentic communities, the richness of the natural environment and a traditional lifestyle, and the sustainable practices of tourism operators.

In a perfect combination of nature and culture, you will discover the Costa Rican concept of Pura Vida, enjoying and sharing a variety of environments full of peace and comfort and experiencing customs and traditions in a breathtakingly diverse natural environment.

#### Wellness

Guanacaste has the ideal conditions to detoxify from stress and the daily hustle and bustle. Here, you can experience wellness tourism as part of the pura vida way of life, which combines physical activity and healthy eating. Enjoy a wide range of activities that renew mind, soul and body. In Guanacaste, you can also experience novel relaxation techniques such as wraps, where your skin is moisturized using volcanic mud, coffee, tropical fruits and chocolate. With hydrotherapy and hot springs, the unique volcanic water of the region can contribute to wellness, while a variety of nature-based activities are also on offer. These include trekking (low-difficulty hikes), forest bathing (breathing pure forest air), earthing (barefoot walking in the earth/sand), high quality healthy gastronomy, food and spa mix (splunch) and consuming local products in contact with nature. The province's main hot springs are found around the Rincón de la Vieja Volcano, Volcán Miravalles and Volcán Tenorio. Tourism operators

#### **Tourism operators**

There is a wide variety of tourism offerings in Guanacaste, including hostels, restaurants, tour operators, agencies and transportation companies. These companies provide quality services for a variety of market segments. You can find international hotel chains that meet quality, infrastructure and service standards, including **Barceló, Hilton, Marriott, Dreams, Riu, Sol Meliá and Occidental**. The tourism sector also includes medium, small and microenterprises, funded by national capital, which offer quality, authentic and personalized services at competitive prices.

#### Access

The Guanacaste region is very well connected as it is located along the Panamerican Highway, making it easy to reach by vehicle or public transportation. **Getting there from San Jose can take anywhere from a few hours to six or seven**, depending on your destination and the traffic.

Without question, the best option is to fly to Daniel Oduber Quirós International Airport, also known as Liberia International Airport. It's the country's secondlargest airport, and the sixth busiest in Central America.

## Introduction









## Northern Guanacaste Cantons

Return to map

2 <u>Tourism Chamber</u>



The canton of Bagaces has been called the "cradle of Guanacaste ecology", due to its great natural wealth and the diverse flora and fauna. Located just north of Palo Verde National Park, the town of Bagaces is the capital of the canton of the same name. Thanks to its closeness to the Volcán Miravalles, residents and visitors can enjoy water parks and thermal spas throughout the year, which have been able to complement their offer with activities such as ziplining, hikes to the volcano, hanging bridges, volcanic clay baths, observation of flora, birds and mammals, mountain biking, and many other activities.

On the slopes of the volcano, the Costa Rican Electricity Institute (ICE) has built the Miravalles Geothermal Project.

How do you get there?

The shortest road route from San

José to Cañas is by the Carretera

Interamericana Norte until you reach

Buses itinerary: *visitcostarica.com* 

Information: <u>www.bagaces.go.cr/</u>

facebook.com/Miravalles

**CLICK HERE** 

for Activities and Tours

in **BAGACES** 

Cañas.

Distance: 185 km.

Duration: approx. 2h 55 min.



Economic life in the canton of Cañas can be divided into two main areas: the cultivation of sugar cane and the production of tilapia; Cañas also has smaller economies such as livestock, rice and cotton, with tourism activity also present. However, tourism remains small-scale and operates more within the scope of rural tourism. Some tourists are attracted by the design of the central church, designed by the famous Otto Apuy.

## How do vou aet there?

The shortest road route from San José to Cañas is by the Carretera Interamericana Norte until you reach Cañas. Distance: 161 km. Duration: approx. 2h 36 min.

#### Buses itinerary: *visitcostarica.com*

Information: @<u>municanas.go.cr</u>



CLICK HERE for Activities and Tours en CAÑAS



La Cruz is the tenth canton of the province of Guanacaste, established in 1969. It borders Nicaragua to the north and contains the main border crossing between the countries (Peñas Blancas). La Cruz is located on the shores of what is now known as the Mirador de La Cruz, from where you can see wonderful and impressive sunsets in which the sun hides in the Pacific Ocean, on the wide horizon.

This viewpoint and the Santa Rosa National Park are its main tourist attractions. The Casona de Santa Rosa is a special destination, a monument to the history of the country that has been preserved since the midnineteenth century. The beaches of La Cruz are wonderful, with the bestknown options including: Junquillal, Cuajiniquil, Jobo, Rajada, Salinas and Manzanillo Bay. Santa Rosa has some of the most beautiful beaches in Costa Rica.

## How do you get there?

Once you arrive in the city of Liberia, continue north on the Carretera Interamericana (Route 1). Distance from Liberia: 65 km. Distance from San José: 267 km. Duration: approx. 3h 55 min.

Buses itinerary: *visitcostarica.com* 

Information: @<u>munilacruz.go.cr</u>

ascatur.com Iacruzguanacaste.com

**CLICK HERE** for Activities and Tours en LA CRUZ



Liberia is located in the northwest of Costa Rica and has all the ingredients it takes to make a very popular tourist spot: the Rincón de la Vieja National Park, a modern international airport (Daniel Oduber Quirós), beautiful churches, an authentic colonial atmosphere, a rich history, picture-perfect beaches and traditional Guanacaste cuisine.

How do vou get there?

From San José, take the Interamericana Norte until you reach Liberia.

Distance from San José: 211 km. **Duration:** approx. 3h 9 min.

Buses itinerary: *visitcostarica.com* Information: <u>muniliberia.go.cr</u>



## LIBERIA



The canton of Carrillo is located 248 kilometers from San José and was created on June 16, 1877, by decree No. 22. The town of Sietecueros was designated as the seat of the canton, and was renamed to Filadelfia. Its main tourist attractions are the Gulf of Papagayo, Playa Hermosa and Panama (Chorotega), Playas del Coco, Ocotal, Guacamaya, and others; the main activities are fishing and diving. In El Coco there are several restaurants and hotels.

#### How do you get there?

From San José, take the Carretera Interamericana Norte to Liberia and from there take the turn-off for Filadelfia.


Distance from San José: 247 km. Duration: approx. 3h 43 min.

Buses itinerary: A visitcostarica.com

Information: <u>municarrillo.go.cr</u>



**CLICK HERE** for Activities and Tours en CARRILLO

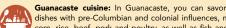


## Cultural and tourism map of Northern Guanacaste

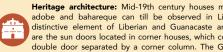


Museums: The Guanacaste region is home to five The Casona de Santa Rosa Historical Museum in La Museum of Guanacaste in Liberia, the Señor de Museum of Religious Art in Liberia, the Museum of the in the Liberia Casa de la Cultura, and the Eco Muse Mines in Abangares.

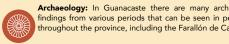
**Cultural Heritage** 



dishes with pre-Columbian and colonial influences, n corn, rice, beef, pork and poultry, as well as fish and The Altura Guanacasteca also has various types of dair and a sweet-making tradition. There are specific area large number of restaurants and sodas can be found the Lagarto River and Limonal, there are many restau sodas with cuisine from Guanacaste and elsewhere. Liberia also offers a wide variety of contemporary cuis beach towns - especially those in the Cuajiniquil area wide variety of seafood dishes. More information he

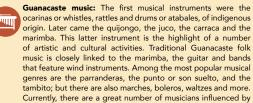


adobe and baharegue can till be observed in Li distinctive element of Liberian and Guanacaste ar are the sun doors located in corner houses, which co double door separated by a corner column. The G hacienda marks another type of construction, wit examples including Hacienda Santa Rosa, La Casona Las Animas de La Cruz and others. There are als schools and other buildings made of wood. More info



Festive activities and celebrations: Throughout the are religious, popular, civic, and other festivities from t of the Guanacaste hacienda, as well as festivals and a heritage artistic activities. These include rodeos, Horsemen, the Coyolera and the Parranda. More info

oughout the province, including the Farallón de Ca



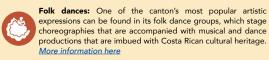


Handicrafts: This region of Guanacaste is known for traditional pottery from La Cruz and woodwork in several cantons, especially in fine carpentry, marimbas and tools such as bateas. Hacienda culture fosters the crafts of saddlery and horsehair handicrafts, among others. Another handicraft from La Cruz is the weaving of majagua. There are also traditional crafts such as sewing that are now expressed in contemporary forms that reflect the region's identity. More information

traditional and contemporary expressions. More information



Popular dances These mainly take place in community dance alls, which feature popular music such as salsa, merengue, cumbia and Creole swing. More information



More information here

museums: Cruz, the la Agonía2 SabaneroPlaya Puerto S Playa Papatur Playa Copal Playa Pila Recent Sabanero Playa Rajada Playa Rajada Playa Rajada Playa Rajada Playa Rajada Playa Rajada Playa Rajada Playa Rajada to Playa Rajada Playa Rajada to Playa Rajada Playa Rajada to Playa Rajada the city of the culture to houses, Playa Rajada Cruz) the notable Playa Rajada Cruz) the notable Playa Copal Contact to houses, ContactContact Contact Contact ContactPlaya Playa Playa Contact Contact Contact Contact ContactContact Contact Contact ContactPlaya Contact Contact Contact Contact Contact Contact ContactContact Contact Conta	and ships in	-	
museums: Cruz, the la Agonía2Playa Puerto SCruz, the la Agonía3Playa Papatur Playa Copal Playa Pila Reparation* exquisite made from as where a the between1Playa Rajada Playa Rajada Playa Rajada Playa Rajada Playa Rajada Playa Rajada 12* exquisite as where a the city of the column12Playa Manzan Playa Monstree The city of 13Playa Toyosa sine, while a - boast a 14Playa Copola Playa Bahía Ju Playa Bahía Ju Playa Guaria Playa Guaria Playa Guaria the columnmade from to houses, to houses, to houses, comation12Playa Matapal Gruz) the notable Con houses, 22Playa Narcite Cruz) Playa Narcite 23aeological etroglyphs añas.25Playa Narcite 25Playa Pieta Playa Pieta Vear there Commationyear there the culture cormation28Playa Virador the culture 29Playa Sombre 33ware the some the33Playa Manzan		Bea	ches in Norther
Cruz, the la Agonia2Playa Puerto Sa Agonia3Playa Papatur Playa Copale Sabanero4Playa Qopal Playa Coyoter6Playa Coyoter6Playa Coyoter7Playa Pilamade from9Playa Rajaday products10Playa Rajadi tass where a11Playa Manzan1: between11Playa Monstre The city of13Playa Bajadi tass where a121-boast a14Playa Bahía Jua-boast a15Playa Bahía Juande from17Playa Cuajinici biberia. A18Playa Cuajinici biberia. A1819Playa Sortija ( Playa Potrero to houses,2221Playa Naranjo22Playa Naranjo23Playa Piaya Piaya Piaya Piaya Playa Sortija ( the culture24Playa Cabuyal aeological2525Playa Naranjo26Playa Virador Playa Pieta27Playa Blanca other non- 30Playa Sortija ( arao si Playa Sortija24Playa Sortija25Playa Virador Playa Pieta26Playa Virador Sortero anas.27Playa Sombre 3328Playa Sombre 3329Playa Sombre 3320Playa Sombre 3321Playa Sombre 3322Playa Sombre 3323Playa Maran		1	Playa Coventillos
IaAgonía3Playa PapaturSabanero4Playa CopalSabanero4Playa CopalSum of the5Playa Coyoter.6Playa Coco77Playa Pilanade from9Playa Ajaday products10Playa Rajadias where a11Playa ManzanIt between12Playa MonstreThe city of13Playa Toyosaas- boast a15Playa Bahía Jurex.16Playa Coronarectificture19Playa Coronarechtecture19Playa Coronacritiberia.A1810Playa Coronacritiberia.20Playa Sortija (i11Playa CoronaCruz)12Playa Naranjo23Playa Naranjo24Playa Cabuyalaeological2527Playa Prietayear there2828Playa Viradorthe culture29Playa Sombre3224Playa Sombre33Playa Maran		2	Playa Puerto Sole
2 Sabanero4Playa Copalpum of the5Playa Coyoter.6Playa Coyoter.6Playa Coyoter.6Playa Pilamade from8Playa Jobod seafood.9Playa Rajaday products10Playa Rajaditaas where a11Playa Manzanurants and12Playa MonstreThe city of13Playa Toyosaa - boast a14Playa Bahía Jurea.15Playa Bahía Junade from17Playa Guarianade from17Playa Cuajinicriberia.A19playa Toyosa20Playa Matapalcriticture19Playa Coronaon hotable20Playa Natapalcoronacaste21Playa Natapalcoronacaste22Playa Naranjoaeological25Playa Nacascoarias.26Playa Huevos27Playa Huevos27playa Prieta28Playa Viradorthe culture29Playa Sombreaother non-30Playa Sombre33Playa Sombre33as playa Manzan33as playa Sombre33as playa Manzan33playa Manzan33playa Manzan34playa Sombre33playa Manzan		3	Playa Papaturro
sum of the5Playa Coyoter.6Playa Coco7Playa Pila8Playa Pila9Playa Pila9Playa Pila9Playa Pila9Playa Pila9Playa Rajada9Playa Rajada9Playa Rajada9Playa Rajadita10Playa Rajadita11Playa Rajadita12Playa Manzan11Playa Monstre12Playa Monstre13Playa Toyosa14Playa Escondita15Playa Bahía Jt16Playa Guaria17Playa Guaria18Playa Corona19Playa Atapal10Cruz)14Playa Potria (I15Playa Narcite16Playa Narcite17Playa Narcite18Playa Narcite19Playa Narcite10Hacienda21Playa Narcite22Playa Narcite23Playa Prieta19Playa Virador10Playa Sombre23Playa Sombre24Playa Sombre25Playa Virador14Playa Sombre23Playa Sombre24Playa Sombre25Playa Sombre26Playa Sombre27Playa Sombre28Playa Sombre29Playa Sombre20Playa Marcan		4	Plava Copal
6Playa Coco7Playa Pilamade from89Playa Pila1099Playa Rajada999Playa Rajada999Playa Rajada10Playa Rajadita11Playa Rajadita12Playa Manzan12Playa Manzan13Playa Monstre14Playa Coroa15Playa Bahía Jt16Playa Guaria17Playa Guaria18Playa Corona19Playa Matapal101919Playa Narcite1010102410Playa Narcite112512Playa Piteta13Playa Virador14Playa Virador15Playa Virador16Playa Virador17Playa Sombre18Playa Sombre19Playa Sombre19Playa Sombre10310191119121013Playa Sombre141915Playa Sombre161917Playa Sombre18Playa Sombre19Playa Marzan19Playa Sombre19Playa Sombre19Playa Sombre1019110191101912019	um of the	5	
rPlaya Pilamade from d seafood.9y products1010Playa Rajaday products1011Playa Rajadias where a l: between1112Playa Manzanurants and1212Playa MonstreThe city of are.1313Playa Toyosaare.1514Playa Bahfa Jtare.1617Playa Guarianade from biberia.1718Playa Corona19Playa Matapal Guanacaste10Hacienda21Playa Sortija (I Playa Narcite22Playa Narcite23Playa Virador24Playa Virador25Playa Virador26Playa Virador27Playa Virador48Playa Virador29Playa Sombre30Playa Sombre33Playa Marana		6	
exquisite8Playa Jobomade from9Playa Rajaday products10Playa Rajaday products10Playa Rajaditaas where a11Playa Rajaditaas where a11Playa ManzanIt between11Playa ManzanThe city of13Playa Toyosasine, while14Playa Escondiaa - boast a17Playa Bahía Jumade from17Playa Guarianade from17Playa CuajinicbiberiaA18playa Corona19rchitecture19Playa Matapalonsist of aCruz)o houses,22playa Narcite20playa Narcito23playa Cabuyal25etroglyphs25aeological25etroglyphs26aas.26playa Viradorthe culture29playa Blancaother non-30playa Sombre33Playa Marcan		7	
nade from d seafood.9Playa Rajada a kajaday products10Playa Rajadi ta sa where a11Playa Rajadi ta a boast a11Playa Manzan urants and12Playa Manzan Playa MonstreeThe city of ta boast a13Playa Toyosa all16Playa Bahía Ju Playa Bahía Ju re.16Playa Bahía Ju Playa Guaria16Playa Guaria17Playa Guaria18Playa Cuajinic iberia.1719Playa Guaria1018Playa Cuajinic iberia.1019Playa Matapal corna1019Playa Matapal corna1119Playa Nortreo iberia.1219Playa Naranjo13Playa Cabuyal aeological etroglyphs2514Playa Prieta 28Playa Virador Playa Blanca other non- 3014Playa Sombre 33Playa Sombre 33		8	,
y products 10 Playa Rajadita as where a 11 Playa Rajadita as where a 11 Playa Manzan Urants and 12 Playa Monstre The city of 13 Playa Toyosa sine, while 14 Playa Escondii a - boast a 15 Playa Bahía Ju nade from 17 Playa Cuajinic biberia. A 18 Playa Cuajinic biberia. A 18 Playa Cuajinic niberia. A 18 Playa Cuajinic productive 19 Playa Matapal consist of a Cruz) h notable 20 Playa Matapal os houses, 22 Playa Maranjo comation 23 Playa Naranjo 24 Playa Cabuyal etroglyphs 26 Playa Prieta year there 28 Playa Virador the culture 29 Playa Blanca other non-30 Playa Jícaro Playa Sombre 32 Playa Sombre 33 Playa Manzan		9	
as where a 11 Playa Manzan L' between 11 Playa Manzan Urants and 12 Playa Monstre The city of 13 Playa Toyosa sine, while 14 Playa Toyosa sine, while 14 Playa Toyosa sine, while 14 Playa Toyosa are. 15 Playa Bahía Ju nade from 17 Playa Guaria nade from 17 Playa Cuajinic iberia. A 18 Playa Corona rchitecture 19 Playa Matapal onsist of a Uranta 20 Playa Matapal onsist of a Uranta 20 Playa Matapal on hotsble 20 Playa Sortija ( Hacienda 21 Playa Potrero to houses, 22 Playa Narcite 24 Playa Cabuyal etroglyphs aeological etroglyphs 25 Playa Nacasco añas. 26 Playa Prieta year there 28 Playa Virador the culture 29 Playa Blanca other non-30 Playa Jícaro 32 Playa Sombre 33 Playa Manzan		10	, ,
E between2Playa MonstreeThe city of13Playa Toyosasine, while14Playa Toyosaa - boast a14Playa Escondianade from17Playa Bahía Junade from17Playa Guarianade from17Playa Guarianade from17Playa Cuajinicbiberia.A18playa Guaria19nade from17Playa Cuajinicbiberia.A18playa Corona19rchitecture19Playa Matapalonsist of aCruz)bi h notable20Playa Sortija (Ib Hacienda21commation23Playa Narcitecommation24playa Cabuyalaeological25etroglyphs26playa Huevosañas.26playa Viradorthe culture29playa Blancaother non-30playa Sombre32Playa Sombre33Playa Manzan	as where a		Playa Manzanillo
The city of 13 Playa Toyosa sine, while 14 Playa Toyosa a boast a 15 Playa Bahía Ju 16 Playa Guaria 17 Playa Guaria 17 Playa Guaria 17 Playa Cajinic iberia. A 18 Playa Corona rchitecture 19 Playa Matapal onsist of a Cruz) th notable 20 Playa Matapal on bouses, 22 Playa Matapal con bouses, 22 Playa Narcite 23 Playa Varanjo 24 Playa Cabuyal aeological 25 Playa Narcite 25 Playa Narcise 27 Playa Prieta 28 Playa Virador 29 Playa Blanca 21 Playa Sombre 29 Playa Sombre 31 Playa Sombre 33 Playa Manzan			
sine, while a - boast a rre. 15 Playa Escondii Playa Bahía Ju 16 Playa Guaria 16 Playa Guaria 17 Playa Guaria 17 Playa Guaria 18 Playa Guaria 17 Playa Guaria 19 Playa Guaria 19 Playa Guaria 10 Playa Matapal 10 Playa Playa Matapal 10 Playa Playa Matapal 10 Playa Playa Matapal 10 Playa Playa Playa Matapal 10 Playa Playa Matapal 10 Playa Pl			
a - boast a are. 15 Playa Bahía Ju 16 Playa Bahía Ju 16 Playa Guaria 17 Playa Guaria 17 Playa Guaria 17 Playa Guaria 18 Playa Corona 17 Playa Cajinic 19 Playa Matapal 00 Playa Matapal 10 Playa Matapa			
IndianIndianIndian16Playa Guaria16Playa Guaria17Playa Cuajinici18Playa Cuajinici19Playa Matapal101810Playa Matapal111911Playa Matapal111911191119111911101110121013111411141115111611161216121612161217111812191219121012111211121212131214121512161217121812191219121012111212121312141215121612171218121912191219121012111212121312141215121612171218 <td></td> <td>• •</td> <td></td>		• •	
hade from 17 Playa Cuajinici iberia. A 18 Playa Corona rchitecture 19 Playa Matapal onsist of a Cruz) h notable 20 Playa Sortija ( Hacienda 21 Playa Potrero to houses, 22 Playa Narcite 23 Playa Narcite 24 Playa Cabuyal aeological etroglyphs añas. 26 Playa Huevos 27 Playa Prieta year there 28 Playa Virador the culture 29 Playa Blanca other non- 30 Playa Jícaro 29 Playa Sombre 31 Playa Manzan	<u>ne.</u>		, ,
hade fromItsFlaya Coronaiberia.A18Playa Coronacrichitecture19Playa Matapalonsist of aCruz)iuanacaste20Playa Sortija (ii h notable20Playa Potreroio houses,22Playa Potreroio houses,22Playa Narciteizmation23Playa Narciteietroglyphs25Playa Nacascoaeological25Playa Nacascoetroglyphs26Playa Prietayear there28Playa Viradorthe culture29Playa Blancaother non-30Playa Nacasco32Playa Sombre33year the33Playa Manzan			
rchitecture19Playa Matapal Cruz)onsist of a iuanacasteCruz)h notable20Playa Sortija (h notable21Playa Potrero o houses,ob houses, ormation22Playa Narcite23Playa Narcite23eelogical etroglyphs25Playa Nacasco anas.26Playa Pietayear there the culture28Playa Virador Playa Blanca other non- 3024Playa Sombre 31Playa Sombre aga Sombre 33year the parade of ormation3127Playa Sombre 3332Playa Sombre 33			
onsist of a juanacaste h notable     Cruz)       h notable     Playa Sortija (i Playa Sortija (i Playa Potrero- so houses, 22     Playa Potrero- 23       iso houses, comation     21     Playa Potrero- 23       23     Playa Narcite 24     Playa Narcite 25       24     Playa Cabuyal etroglyphs añas.     26       27     Playa Huevos       27     Playa Prieta       year there the culture     29       other non- parade of ormation     31       23     Playa Sombre 33       24     Playa Marzan			
NanacastePlaya Sortija (ih notable20Playa Sortija (ih notable21Playa Potreroso houses,22Playa Potreroso houses,22Playa Narcitegrmation23Playa Narcite24Playa Cabuyalaeological25Playa Nacascoetroglyphs26Playa Huevosañas.27Playa Prietayear there28Playa Viradorthe culture29Playa Blancaother non-30Playa JícaroParade of31Playa Sombre32Playa Sombre33year the33Playa Manzan		17	· ·
Hacienda so houses, prmation21Playa Potrero Playa Narcite 23aeological etroglyphs añas.22Playa Narcite Playa Narcite 2324Playa Cabuyal 25Playa Nacasco Playa Nacasco 27year there the culture28Playa Virador Playa Blanca other non- 3029Playa Jícaro Playa Sombre 33269Playa Sombre 3327		20	
aeological     22     Playa Nancite       aeological     23     Playa Nancite       aeological     25     Playa Nacasco       arinas.     26     Playa Huevos       27     Playa Prieta     28       year there     28     Playa Virador       the culture     29     Playa Blanca       other non-     30     Playa Nacasco       ormation     31     Playa Nacasco       32     Playa Sombre     33       abaya     Playa Manzan			
23 Playa Naranjo 24 Playa Cabuyal 25 Playa Nacasco 26 Playa Huevos 27 Playa Prieta 28 Playa Virador 29 Playa Prieta 28 Playa Virador 29 Playa Blanca 20 Playa Blanca 20 Playa Sombre 32 Playa Manzan 29 Playa Manzan			,
24 Playa Cabuyal etroglyphs añas. 26 Playa Nacasco 26 Playa Huevos 27 Playa Prieta 28 Playa Virador 29 Playa Blanca other non- 20 Playa Blanca 31 Playa Nacasco 32 Playa Sombre 33 Playa Manzan	ormation		,
aeological     25     Playa Nacasco       etroglyphs     26     Playa Nacasco       añas.     26     Playa Huevos       27     Playa Prieta       year there     28     Playa Virador       the culture     29     Playa Blanca       other non-     30     Playa Jícaro       Parade of     31     Playa Nacasco       ormation     32     Playa Sombre       33     Playa Manzan			
etroglyphs     25     Playa Macasco       añas.     26     Playa Huevos       27     Playa Prieta       year there     28     Playa Virador       the culture     29     Playa Blanca       other non-     30     Playa Jícaro       Parade of     31     Playa Nacasco       ozrmation     32     Playa Sombre       33     Playa Manzan	aeological		
year there the culture other non- Parade of ormation 27 Playa Prieta 28 Playa Virador 29 Playa Blanca 0 Playa Jícaro 31 Playa Nacasco 32 Playa Sombre 33 Playa Manzan	etroglyphs		
year there 28 Playa Virador 29 Playa Blanca 29 Playa Blanca 29 Playa Blanca 20 Playa Jícaro 20 Playa Nacasco 32 Playa Sombre 33 Playa Manzan	añas.		
year there the culture other non- Parade of ormation 31 Playa Jícaro 31 Playa Nacasco 32 Playa Sombre 33 Playa Manzan			•
other non- Parade of ormation 31 Playa Jícaro 31 Playa Nacasco 32 Playa Sombre 33 Playa Manzan	year there		•
Parade of ormation 31 Playa Nacasco 32 Playa Sombre 33 Playa Manzan			
ormation 31 Playa Nacasco 32 Playa Sombre 33 Playa Manzan			
33 Playa Manzan			Playa Nacascolo
wore the			Playa Sombrero
2/ Playa layanita	were the		Playa Manzanillo
ndigenous 34 Playa iguanita		34	Playa Iguanita
ca and the	5	011	

	35	Playa Monte del Bai
	36	Playa Arenilla
	37	Playa Chorotega
		(Panamá)
	38	Playa Buena
	39	Playa Hermosa
	40	Playa Calzón de Pob
	41	Playa Penca
	42	Playas del Coco
	43	Playa Ocotal
	44	Playa Azul
	45	Playa Matapalo
	46	Playa Matapalito
Cruz)	47	Playa Guacamayita
lal	48	Playa Guacamaya
	49	Playa Zapotal
	50	Playa Danta
	51	Playa Pan de Azúcar
I	52	Playa Prieta
	53	Playa Penca
z)	54	Playa Potrero
e	55	Playa Blanca
	56	Playa Flamingo
	57	Playa Brasilito
	58	Playa Conchal
	59	Playa Zapotillal (Mir
	60	Playa Nombre de Je
	61	Playa Real
	62	Playa Roble
	63	Playa Honda
	64	Playa Ventanas
	65	Playa Grande
	66	Playa Tamarindo
	67	Playa Punta del Mac

n Guanacaste 🗥 🔛

Plava Monte del Barco

#### Click on the following links and you will find information about companies of the zone registered by: Hotels EMERGENCIAS 9-1-1 Ā Car rental **Restaurants Tips for traveler F** Travel Agencies Bus itinerary 鵟 Directory of certified guides **Certified carriers**

### **ARCHITECTURAL HERITAGE**





60 61 62,

63

#### **4** Casa de la Cultura Bagaces

☆<sub>Peñas</sub>

T.

La Cruz

MH Hacienda Santa Rosa

**EEF** Horizontes

**\*** 

Guanacaste

National Park

 $\bigcirc$ 

Curubandé

21

 $\bigcirc$ 

21

Filadelfia

🔬 (88) (§

Liberia

Ô

Rincón de la Vieia

RE

11

Palo Verde National Park

Lomas de Barbudal

**Biological Reserve** 

 $\bigcirc$ 

164

۵ 🗠

1

Towns

Bagaces

National Park

s 🛹 🛉

 $\bigcirc$ 

9.8

Santa Rosa

 $\bigcirc$ 

Gulf of

Papagayo

National Park

0

3

Ŧ

44 43 42

Portegolpe

Las Baulas

de Guanacaste

Marine National Park

Villarreal 👩

22

Roca Bruja

2

40, 39, 38, 37, 36 41, 39, 38, 37, 36

Sardinal

Carrillo

Cartagen

Blancas

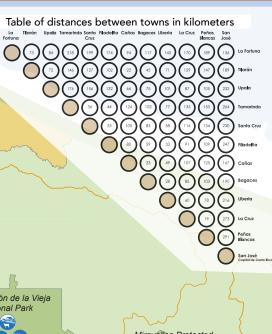






Information here

12



Miravalles Protected Miravalles-Jorge Manuel Dengo NP

Zone



#### Information here

### **Tourism Activities:**

Observation of flora, fauna and birds. The publicly protected areas in the Guanacaste Conservation Area as well as private nature reserves offer pleasant experiences amidst the diverse natural surroundings.



(Irano



Sun, beaches and sunsets. Along the Pacific coast of Guanacaste, we find several of Costa Rica's most beautiful

beaches, which offer dreamy sunsets.

Spot birds, dolphins, whales, devil rays and turtles

Volcanoes. Make the most of your day by visiting some

of the most striking volcanoes Costa Rica has to offer, including Rincón de la Vieja, Tenorio and Miravalles.



Day and Night Hikes. Hikes are a very important way of observing natural and cultural attractions.



Photography. Photographers can take full advantage of the varied cultural, archaeological and scenic options, as well as the richness of the flora and fauna.



Thematic activities. Make the most of thematic activities, which include adventure and ecological parks, access to water activities and hot springs, ziplines, suspension bridges, trails, slides, ocean activities, botanical gardens, and sanctuaries of native and exotic animals.



Nightlife. A wide array of restaurants, bars and hotels offer nightly entertainment to visitors.

#### **Adventure activities**



Diving and snorkeling. A wonderful destination for diving and snorkeling enthusiasts. Home to turtles, manta rays, sharks and many schools of different fish.



Experience the adrenaline of kitesurfing, ziplining, canyoning, rappel, horseback riding, hiking, ATVs, mountain biking, kayaking, canoeing, rafting, surfing, stand up paddleboarding, jetskiing, waterskiing, tubing, an much



Sport and river fishing. The crystal-blue Pacific and its ivers beckon, where you can find some of the best sport fishing options in the world.



Waterfalls. Immerse yourself in the refreshing pools of waterfalls such as Llanos del Cortés, La Cangreja and La Oropéndola, Rincón de la Vieja, Aguilar and Buenos Aires, Cabromuco, Escondida, and many more.

#### **Wellness Tourism**

editation done right".

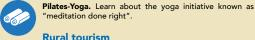


Clay and hot springs. Enjoy the soothing properties of the volcanic mud that you can spread on your face and body, and then rinse off in the volcanic hot springs that are naturally heated by the Rincón de la Vieja and Miravalles volcanoes. Experience a soothing and relaxing therapeutic experience



Spas. Spend a day in the different spas receiving a variety of treatments. Enjoy a relaxing massage and volcanic mud treatment, exfoliations, masks and full body baths with volcanic mud, then relax in the jacuzzi or sauna









See Costa Rica's countryside and traditions on a tour through the heart of Guanacaste. You will tour the province and visit several villages, where you will learn about the history and customs of the region as you approach the sites of interest.

## Activities schedule North Guanacaste



## Activities schedule North Guanacaste

F	EBRUARY	30	<b>Liberia:</b> Celebration of the renaming of	
Last week of February	<b>Liberia:</b> Liberia's civic festivities are held in		Ciudad de Guanacaste to Liberia	
and first week of March	the city and fairgrounds.	Second Sunday of May	<b>Cañas:</b> Horseback riding on the Arreo trail in support of animal rescue	
February 21-24	La Cruz - Fiestas de Puerto Soley (generally in the second-last or last		JUNE	
	week).	5	Bagaces:	
First week	MARCH Liberia:	J	Celebration of San Caralampio, patron saint of Bagaces (bull riding, ribbon races)	
	Tope de Toros, leaving the Río Liberia at the height of the royal bridge and crossing the city up to the traffic circle during the civic festivities	Second Sunday of June	<b>Cañas:</b> Tribute to authors from Cañas.	
19	<b>Cañas:</b> Saint Joseph's Day, Patron Saint of	Fourth Sunday of June	<b>Cañas:</b> Music Day, tribute to the musicians of Cañas.	
	Cañas, Civic Festivities and Cultural Week		JULY	
Second Sunday of March	Cañas: Boyero Day	16	<b>La Cruz:</b> Fiesta de la Virgen del Mar (Cuajiniquil	
20 Liberia & La Cruz: Celebration of the Battle of Santa Rosa in Santa Rosa National Park. Ceremony to commemorate the	12	boat parade). <b>Cañas:</b> Anniversary of the Cantonato de Cañas 1878.		
	battle against the Filibusteros, organized by MEP and SINAC and artistic presentations.	Week before July 25	<b>Liberia:</b> Livestock Fair: Exhibition of cattle,	
	APRIL		horses, riding, sale of traditional food and handicrafts, concerts, dances. For	
First Thursday of the month	Holy Week: Different activities are carried out in the towns as representations of the life and death of Jesus Christ; these are performed around the Catholic churches.		two weeks, activities such as horse parades, exhibitions of livestock and agricultural machinery, traditional food sales and bull riding take place. Held at the Chamber of Livestock Farmers of Liberia.	
Del 11 al 14	La Cruz Civic Festivities of La Cruz	25	<b>La Cruz:</b> Annexation of Nicoya (Guanacaste) to Costa Rica (Parade from the UNED to the town center).	
	MAY	25	Liberia: Commemoration of the Incorporation	
3	<b>La Cruz:</b> San Isidro Labrador Day. Fiestas Patronales		of the Partido de Nicoya to Costa Rica, a civic act with parades of Guanacaste traditions (folk dances, traditional	
<b>Liberia:</b> Rosary of the Dawn - performed every Saturday in May at 5:00 am in the temple and in procession through the			dances, music of cimarronas, costumes, floats, popular theater, etc.) are carried out through the city's main streets and avenues.	
	streets, in places such as Liberia.			

	AUGUST
2	<b>Liberia:</b> Day of the Virgen de Los Ángeles in the church of Los Angeles and Cañas Dulces neighborhoods.
2	<b>Bagaces:</b> Celebration of the Virgen de los Ángeles. Hike between Aguacaliente and Salitral, leaving from the park.
SI	EPTEMBER
First week of September	Liberia: Liberia's cultural week, in different areas of the city with various activities (marimba nights, dances, retretas, concerts, book sales)
4	<b>Liberia:</b> Origin of the old town of Guanacaste (now Liberia)
13	La Cruz: Handoff of the Independence Torch at the Peñas Blancas border crossing, beginning its journey to the rest of the country.
14	La Cruz y Liberia: Lantern Parade and Torchlight Parade - both lantern activities take place on September 14, with the local population and students parading with a representation of the lanterns used at the time the Act of Independence was signed. It is carried out in the schools and colleges of the each town.
15	La Cruz y Liberia: Costa Rican Independence Day (Celebration and parade of bands in the main streets).
	OCTOBER
12	<b>La Cruz y Liberia:</b> Meeting of Cultures Day (activities in the Central Park or educational centers).
31	La Cruz y Liberia: Celebration of the Costa Rican Masquerade in educational institutions.

Ν	NOVEMBER
Second week of November	Liberia: Sabanero Day, Central Park. The are ribbon races, food and handicra sales, and more.
	Fiestas Patronales of Santa Cecilia
[	DECEMBER
7	<b>Bagaces:</b> Anniversary of the Cantonato c Bagaces
8	Liberia: Festivities of the Immaculat Conception. Celebrated in th esplanade of the Central Park of Liberia, novena (prayer) in honor of the Immaculate Conception, and sa of food.
8	<b>Bagaces:</b> Day of the Immaculate Conception.
8	<b>Cañas:</b> Day of the Immaculate Conception Parish service with cultural activities.
First Saturday in December	<b>Liberia:</b> White Christmas Festival
Second Sunday in December	<b>Cañas:</b> Christmas Parade.
22-25	<b>Cuajiniquil:</b> Fiestas patronales

Cruceña Fair: This fair takes place on the last Saturday of the month in the Central Park of La Cruz, where visitors can purchase local products and handicrafts.



## Crafts with Identity





An organization local artisans called Colectivo Artesanal La Huaca is a collective composed of talented researchers who search for hidden treasures in their observation of the identity and history of Guanacaste. Each member reinterprets this richness and creates handcrafted utilitarian and decorative products with a local flair.

#### Bagaces Handicraft and Cultural Market

We are an association of artisans, artists, cultural promoters and community leaders seeking to maintain local talent by selling our authentic handmade products. These products contain our local identity and generate economic benefits for our families while also raising the profile of our talent, culture, traditions and customs.

#### Yasuara Francisca Rodríguez Torres

Native of Bagaces, Guanacaste. She works in handicrafts, mainly in the creation of traditional Costa Rican rag dolls, which represent part of our history.



She also works on other handicrafts using recycled materials such as newspaper, bottles, dass, acrylic paint, brushes, fabrics, lace, thread, needles, accessories, etc.

#### 🌈 (506) 7170-6300 🖂 yasuararodri@gmail.com

#### Jícara Handicrafts

Handicrafts made with the shell of the calabash fruit, or jícara, are a hallmark of the canton of Bagaces. The community of Falconiana de Bagaces, in Hacienda el Jicaro, is particularly famous for these crafts, with a family of visual artists who have taken this art form in new directions.

The Badilla family is seeking to continue this tradition and indigenous skill, carving the calabash for different uses in kitchen implements, work and other uses. Their art is also used in musical instruments such as maracas, güiros and

quijongos, among others. **Contacto:** Tania Badilla, tel: 6107 9414



La Huaca is the result of a training program that seeks to support handicrafts with a local identity. This training involved artisans from the Guanacaste region from October 2013 to July 2014, as part of the activities of the Tourism Development Department of the Costa Rica Tourism Board. Its objective is for tourists to enjoy the travel experience and take a unique product back with them, one that has been forged by the hands of local artisans.



### Take a sample of the color and beauty of northern Guanacaste back home with you!

The catalog below contains a wealth of quality handicrafts from local artisans at excellent prices.



See catalog here



Your purchase helps to

support our small business

Handicrafts store, Artecruceña de nuestras manos para el mundo. Located in the Central Park of La Cruz.

#### Julián Bustos - CRIN HANDICRAFTS

Bustos is a sabanero whose expertise in the traditional 📂 techniques of making accessories with horsehair is well respected in the community. This technique, formerly used by sabaneros in the ranches of the Guanacaste region, consists of using the hair from the horse's neck, called crin, as raw material for riding accessories.

Si.cultura.cr/personas/julian-bustos







The cultural heritage of Guanacaste is very rich and diverse. For tourists visiting the area, its wonderful beaches and national parks are just the start: it also boasts a rich local culture full of customs, traditions, historical architecture, diverse cuisine, music, dance, retahílas and riddles, sayings and beliefs, stories, legends and sabanero culture that makes the tourist experience simply unforgettable.

## Cultural Heritage

## Cultural Heritage

Return to map

Liberia, known as the White City due to the powdery white gravel used in construction, is the most developed city of Guanacaste. It is where basic In the area you will be able to enjoy a variety of services, hotels and restaurants are located, along with the airport. Liberia is also home to significant cultural, culinary and artistic expressions (dance, music, handicrafts).

La Cruz, Carrillo and the La Cruz Coastal Tourism Corridor are intriguing destinations for those who want to experience rural fishing communities such as Cuajiniquil, Puerto Soley and El Jobo. Visitors will also be able to enjoy the Mirador de La Cruz and other sites of great historical importance such as La Casona in Santa Rosa National Park. The Papagayo tourist pole offers abundant lodging options in the Playa Panama, Playa Buena and Punta Ballena sectors, complemented by the tourist corridor from Playa Hermosa to Playa Matapalo.

The cultural activities and expressions of the area are particular to Guanacaste, including the lowlands or bajura. These include bull riding, traditional national festivities, and Carrillo's status as the "archaeological city of Costa Rica".



#### **Bagaces, Cañas & Islita**

tourist activities related to rest, health, culture, adventure and nature, since the area around Rincón de la Vieja National Park offers a wide variety of activities concentrated around the Curubande and Cañas Dulces sectors. These include incredible options of high quality spas that are immersed in the natural surroundings. The Papagayo tourist pole also offers a remarkable selection of beaches.

Guanacaste's cultural expressions include activities that can be seen throughout the region: bullfights in rustic wooden rings, wooden houses with corrals and stables, domestic animals (chickens and cattle), wood stoves and adobe-style ovens. Take a look at the traditional ox carts of Guanacaste, the carretas - in fact, why not take a ride in one? The design of the ox carts highlight the original color and texture of the wood, giving them a more rustic touch and highlighting the beauty of the craftsmanship. Sometimes they lack the usual walls, since some ox carts are not used to transport grain, but rather tree trunks or even roots and branches.

Guanacaste is a province that has one of the most authentic collections of its folklore and local traditions. which is highly valued by Costa Ricans. It is a hotbed of traditional and folk songs, some of whose authors are known and others of which are not, which are known across the country as: El Punto Guanacasteco, El Torito, Pasión, Amor de Temporada, Pampa, and El Cambute. It's a region where you can enjoy the joyful melodies of the marimba, delicious food, local handicrafts, sabanero culture and villages with cultural expressions of dance and music that are on display during the village festivals or in cultural events throughout the year.

The region is known for the production of instruments such as drums, juques, quijongos, ocarinas, chirimías, pitas (made from animal bones), guitars and the marimba, which can be purchased or enjoyed with the local people.

To enjoy the music of the area, click on this link www.sinabi.go.cr

The region is also credited with birth of the cheerful "bombas" or "retahílas", improvised poems that enliven the festivities in most Costa Rican towns.

### Other cultural activities



Bull riding is an activity is part of an important festive ritual in the traditions of Guanacaste.



La Burra: This group of riders on horseback occurs on the last day of the civic festivities. They ride in ridiculous costumes accompanied by a donkey and visit the bars of the city to the sound of a trumpet.



La Parranda: You can enjoy them in the salons of the towns, and consists of a traditional regional dance that is enlivened by the sound of the marimba.

## Cultural Heritage

They are told to liven up parties and make people laugh. Bombas are rhyming couplets that are frequently a little over the top; they always begin with the word "Bomba" and end with the expression "Uyuyuy Bajura". For example:

## \* ¡Boomba!

"Èn una linda mañana oi cantar un jilguero 🔺 y en su cántico decía lo mucho que yo te. quiero.

Uyuyuy Mamita!"

### ¡Boomba!

Ayer pasé por tu casa y me tiraste una chancleta; me la comí, creyendo que era chuleta

¡Uyuyuy Bajura!

(Yesterday I passed by your

thinking it was a pork chop)

house and you threw a

sandal at me//l ate it up,

(One lovely morning, I heard the goldfinch sing and in its song it said how much I love you)



Photo: MCJ



La Diana: A popular option during town festivals, consisting of a walk very early in the morning (5 a.m.) through the different streets of the towns, with parrandera music, sung by cimarrona musical groups and accompanied by firecrackers.

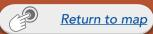




Horseback riders parade: Watch the riders during the civic festivities in the main cities; firecrackers bursting announce that the parade is about to begin.

La coyolera: These are parties organized in some towns in a large and shaded patio of a house where the cut trunks of the coyol palm (Acrocomia aculeata) are placed to extract the fermented sap, called coyol wine (vino del coyol), which is then consumed by the attendees.

More information here



The reins in her own hands

or led by a footman





Mario Cañas

vernacular architecture on display

Ruiz Park

Center of Liberia with its

The tradition of the tope de toros is the only one of its kind anywhere in Costa Rica. It consists of a "tope" or town meeting, with the partygoers and dignitaries entering on horseback or on foot, along with clowns, and musicians called cimarronas. The bulls ("toros" in Spanish, hence "tope de toros") are brought down from the farms in the Puente Real highlands along the Río Liberia, arriving every day at noon during the civic festivities. The bulls are handed over to the Master of the Plaza or the President of the Festive Committee, who then begins the herding of the bulls through the city's historic center. **Route through the Historic** 

(Liberia Cultural Association, 2015)

People on foot... who spontaneously engage in the tradition of meeting and exhibiting the herding of cattle through the streets of the city

The clowns...

The giant, the dwarf, the devil, the witch, the skull, la muerte quirina, the tiger, the naked devil, la segua, la llorona, el cadejo.

> The band of cimarronas

> > The cowboys and horseback riders

> > > The queen of the festivities on horseback

The bulls may be steers or oxen

The **emblematic** tour includes:

### 4 of Liberia's historic neighborhoods

Clachar 1 Condega 2 La Victoria 3 Los Ángeles Esperanza 4 Los Cerros

The Zúñiga

House

Castrillo House

Gobernación

Puente

Real

La

It crosses through part of Liberia's invaluable architectural heritage

Puente Real The Zúñiga Clachar House La Gobernación The Kiosk of Parque Mario Cañas The Ascensión Esquivel Ibarra School The Esperanza Castrillo House The Liberian Barracks La Barrera Bullpen at the Camilo Reyes Plaza de Toros

"...as we learn to think together, act together, to take care of what interests us, what has value to us, what holds esteem..."

(M. Hernández, personal communication, November 22, 2017).

Design: Rosslyn Sánchez Researcher: Ma. Soledad Hernández Source: Liberia Cultural Association, 2015

## Cultural Heritage

## The Guanacaste cattle ranch and its cultural universe



Hacienda El Viejo. Photo: Ma. Soledad Hernández

In the case of Guanacaste, the crossbreeding and appropriation of the bullfighting culture and the elements that surround it are part of centuries under a colonial logic in which cattle ranching emerged as the main economic activity of Costa Rica's northern Pacific region, especially in Guanacaste. The settlement of the haciendas, or ranches, in the town of El Guanacaste (now called Liberia), enabled a very rich culture to emerge. This culture is intimately connected to the land, its biogeographic spaces, its varied natural resources, and, of course, the social groups that remade it over time.

The community learned skills in these daily work spaces: herding, riding, horseshoeing, making horsehair and tools, as well as the

songs, music and dances in the guttural afternoons of the pampas. All of these are important aspects of the wisdom and worldview of Guanacaste.

## Cuisine

n Guanacaste, you can savor exquisite dishes with pre-Columbian and colonial influences, made from corn, rice, beef, pork and poultry. The emblematic dishes and drinks on the menu include pozol, meatballs, tamales, yoltamal, tortilla comalera, tortilla revuelta, sopa borracha, gallina inchida, vigorón, arroz de maíz, carne en bao and ayaco. You will also be able to taste the cajeta de papaya lustrada, cashew sweets, empanadilla de conserva, limón lustrado, polvorón, marquesote lustrado, tamal asado, tamal de olla, atol de maíz, piñonate, horchata, resbaladera, pinolillo. So delicious you won't be able to resist!

Guanacaste has an expansive coastline on the Pacific Ocean, meaning that its cuisine heavily features fish and seafood. The most commonly used fish in Costa Rican cuisine include tuna, sea bass, cod, sardines, mackerel, red snapper, grouper and shark. River fish such as tilapia, trout and salmon are also frequently caught and eaten. The catch also includes a large

number of crustaceans and mollusks, with the most popular including shrimp, chuchecas, pianguas, octopus, squid, clams, oysters, crabs, lobsters and several other types of shellfish.

<u>Return to map</u>

Fish and shellfish are used in a variety of dishes. The most popular is ceviche, which is usually made of corvina or shrimp, cooked in lemon juice, onion and cilantro. Other popular dishes are rice with shrimp, squid or shellfish; seafood cooked with garlic or butter, paella, seafood soup, grilled lobster, breaded seafood milanesa, salad with tuna, salpicón and fish fillets or fried whole fish. Among the traditional dishes of Guanacaste, it is customary to eat fish whole, filleted, fried, in sauce, breaded, "a la milanesa", or stuffed with seafood. Corvina and red snapper are the most frequently used.



stuffed with pork, potatoes, olives, mayonnaise, tomato sauce, garlic, onion, coriander, sweet chili, pepper and cumin and finally fried in pork lard.



A dish made from flank steak (cecina) cooked in layers with ripe plantains, which are placed in a pot covered with the peels of ripe and unripe plantains.

LOBSTER

For more information visit:

Recipe book Guanacaste

juice.

Dianzateyviaja.com









A regional favorite, eaten on its own or stuffed and seasoned with garlic, butter, onion, basil, salt and lemon

Resbaladera is a delicious drink made from rice, barley, milk, cinnamon, nutmeg and sugar.



A dish made from pork and corn.



A dessert prepared with corn, ground cinnamon and sugar. It is eaten hot or cold.

22



A tamale made with tender corn, sour cream, fresh cheese, sugar and salt.



A dessert made from roasted corn, eggs, lemon peel, sugar cane liquor, cloves and panela.



Made of white or yellow corn, with dry cheese, lard and salt, ideal to go with a cup of coffee.



A tortilla made with corn and water. A traditional fixture of the area, regularly served with various traditional dishes or eaten with cheese, cuajada or picadillos.









## Cuisine



A dish prepared with finely chopped cabbage with tomato, onion and lemon, combined with cassava and pork rinds.



A dish prepared with corn and free-range chicken seasoned with coriander, onion, chili and garlic.



A dish prepared with tender ayotito, corn, milk, oregano, pepper, sugar



A dish made from fish cooked in lime juice with onion, coriander, salt, pepper, chili and sugar.

Drinks from Guanacaste

#### Horchata

Horchata is a tasty drink made from rice, milk, cocoa and cinnamon



A refreshing drink made

from pujagua corn, water and sugar to

#### **Resbaladera**





Drink made from pujagua corn flour, cooked for about an hour and sweetened with sugar or panela. It can be left at room temperature, where it ferments to make enchiche. Sometimes ginger is added to taste.

#### Leche dormida

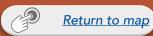
Leche dormida is prepared from curd, lemon, sugar and occasionally cinnamon.

#### Vino de coyol


It is a beverage made from the sap extracted from the coyol palm (Acrocomia vinifera) through a natural fermentation process.



## Landmark buildings of Liberia



Enjoy Liberia's colonial architectural heritage, featuring baharegue, adobe, sun doors, tiles, patios and internal courtyards, much of which is built in white.



#### La Antigua Gobernación

Declared a Relic of Historical and Architectural Interest in 1983. It is located on the south side of the church of the Immaculate Conception Parish. With an adobe construction dating back to 1850, it has been a witness of important historical, political and social decisions in the province of Guanacaste and currently hosts various activities that seek to preserve the cultural values of the region, including photographic exhibitions, sales of traditional food and artistic performances.



The Calle Real: Located on the south side of the church of the Immaculate Conception Parish. Its colonial-type urban structure is characteristic of the old town, using materials such as adobe, tile, bahareque, sun doors and tile roofs.

The buildings of the Calle Real include the following:

#### **Garnier Family Complex**

The complex is located 150 m east of the Antiqua Gobernación. It was built in bahareque with a sheet metal roof. It has a weak neoclassical influence, which can be seen in the work of the plinths with geometric figures.



#### The Zúñiga Clachar House

Declared to belong to the Architectural Heritage of Costa Rica in 1999. The structure shows a neoclassical influence in the geometric reliefs of the plinth (edged stone), built with adobe and a tile roof. Fretwork wood moldings are indicative of the late 19th century boom in wood technology. The interior of the house also has frescoes on the ceiling of the living room.





### Universidad de San José

A slight Victorian influence is visible in the triangular tapestries that crown the side volumes, and in the layout of the corridor with a main door and two side doors, which become the main door of these volumes.

Location: 250 meters south of the Antigua Gobernación de Guanacaste.



#### **Baldioceda Family House,** Liberia

Located 150 m east of the Antiqua Gobernación in Liberia. It was built in bahareque with a tile roof. It exhibits a neoclassical influence that can be seen in the pilasters attached to the walls, the window work and in the graphics of the semicircular arch. It also has a Caribbean influence brought by the United Fruit Company, which can be seen in its monitor.



## Landmark buildings of Liberia

### The bridge of the Calle Real

A construction of great historical value, as it was an important access road to Liberia. The metal structure was erected in 1907. At present, the construction is being preserved as it is of great cultural and architectural value.





#### The Ascensión Esquivel Ibarra School

It was declared to be of architectural interest in 1990. Located on the southeast side of the church of the Immaculate Conception Parish in Liberia, it was the town's first school when it was built in 1904. It is built in bahareque and has a sheet metal roof, sash windows, a plinth or pilasters attached, with a sash that runs along the building and divides the first and second floors.



### Señor de la Agonía Museum of Religious Art

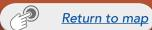
This museum was created to recover and revitalize the heritage and religious and cultural traditions of Liberia. The collection is composed of objects of value in the historical and cultural context of the turn of the century. It was a time in which the architecture reflected a different lifestyle and religious fervor, with spiritual and humanistic values that are disappearing.

### **Old Margarita** Guesthouse

Located 200 m east of the Antiqua Gobernación, in front of Bar México in Liberia. It was built in bahareque with a tile roof. It exhibits Caribbean influences in the fretwork wood balconies and columns, as well as a

fretwork wood finish that runs along the roof and windows with eaves. Its architecture shows significant adaptations to the climate, with cross and dynamic ventilation. White reflects light and tends to enlarge spaces.

## Landmark buildings of Liberia





#### The Hermitage of Señor de la Agonía Liberia

Declared to belong to the Historical and Architectural Heritage of Costa Rica in 1999. It is located at the end of Avenida 25 de Julio. The construction was started by Don Baltasar Baldioceda in 1854 and was finished at the end of 1865. It has an adobe construction, red brick floor and tile roof. The ciboria and the rose window stand out in the pediment. In the tympanum of the facade or entrance frame, there are pilasters and attached columns.



#### Casa de las Muñecas

The complex is located 300 m east and 150 m north of the Antigua Gobernación. Its name, which means "house of dolls" is because it has reliefs with dolls on the windows. It was built of bricks with a sheet metal roof, the trimmings and a kind of cornice over the windows show a neoclassical influence. The moldings on the windows and the panels are typical of the urban architecture of San José with Art Nouveau influence.

#### Casa de la Cultura and Museum of the Sabanero

It was declared to be of architectural interest in 1989. It is located 300 m south and 100 m west of the Antiqua Gobernación

and dates to 1833. It has a colonial type architecture, with bahareque construction, wood, a tile roof and a sun door. In 1986, it was designated a Casa de la Cultura.

At present, it also houses the Sabanero Museum, which seeks to preserve everything related to the life of the sabanero, the term used for the region's cattle ranchers. The work of the laborer, the sabanero, the rancher and the cook is represented through the tools of their trade as a tribute to the functions they perform in the life of the hacienda, or ranch.



### Parish Church of the **Immaculate Conception** of Liberia

It is located in front of the esplanade of the Central Park. The building is noteworthy for its recent construction and not following the traditional architectural patterns.

The place of worship has its own characteristics, including three peaks at the front symbolizing the Father, Son and Holy Ghost. Its five peaks, if seen from east to west, represent the community united in prayer. The symbolism, from beginning to the end, shows the Christian community united with the Holy Trinity thanks to prayer, which must be free. That is why the interior of the church has no columns of any kind.

The one column located to the side is that of the bell tower, which incorporates the Immaculate Conception, with its bells and cross managing to strengthen the bond of communication between the divine and the terrestrial (Carrillo, personal communication, January 2006).



### La Comandancia

Declared and incorporated into the Historical and Architectural Heritage of Costa Rica in 1998.

It is located 150 m northwest of the church of the Immaculate Conception Parish. The construction of the barracks began in 1932 and was completed in 1940; it was built with concrete and designed to house troops.

It is characterized by a military style typical of barracks and prisons, with a nod to medieval or fortified architecture, with towers and battlements, not to mention neoclassical elements such as cornices and pilasters with semicircular frames at the entrances.

It has a deep well to supply water, with a division where ammunition and weapons were kept, and four strongpoints in the upper part.

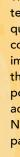
In 1990 it passed out of the hands of the police due to an initiative by the Friends of the Museum Association to develop a Regional Museum that would function as an amphitheater of Guanacaste culture.



Declared to belong to the Architectural Heritage of Costa Rica in 2004. Located in the Central Park, it is an element of great cultural value not only for its construction, but also as an amphitheater for the exhibitions by bands and everything related to folklore.







## Landmark buildings of Liberia

#### The Mario Cañas Ruiz Park Kiosk



The Sabanero Monument



Located on Avenida 25 de Julio. this monument represents the sabanero, a key character of the plains of Guanacaste, highlighting the cultural heritage of the city of Liberia.

Cannillo

### Casa de la Cultura

The Casa de la Cultura of Filadelfia de Carrillo, built in the mid-nineteenth century, is a sample of the vernacular architecture of bahareque and wood and is one of the few of its kind still standing in the community. The building, due to its age, construction system and the importance of the different uses it has had throughout the history of the town, has heritage value for the community. Declared and incorporated to the Historical and Architectural Heritage of Costa Rica, according to Executive Decree No. 28698-C, published in La Gaceta No. 117 of June 19, 2000, of State character. Property of the Municipality of Carrillo.



## Landmark buildings of La Cruz



La Cruz

Casona de Santa Rosa 1955 fighters

### La Casona de Santa Rosa



Located in one of the largest haciendas in the country, founded in 1750. The casona, or manor house, houses the Historical Museum,

where visitors can enjoy the architecture and exhibits of antique objects that were used in the daily work of the Guanacaste haciendas and the Battle of Santa Rosa, where Costa Ricans faced the invasion of William Walker and his filibusteros on March 20, 1856.

La Casona is located 35 km from the city of Liberia, the capital of the province, and 270 km from the nation's capital.

#### Stone Corrals, Hacienda Santa Rosa



structures, e v e r a l compartments built of solid stones, were used for different activities related to

the cattle ranching at Hacienda Santa Rosa. They have reportedly been used since 1700.

These corrals were used in the activities of identifying, deworming and concentrating the cimarrón cattle brought in from the countryside by the sabaneros. The construction is a testament to the skill of our ancestors, since the stones were placed in such a way that no adhesive material was needed to support them.

## Cañas

#### El Farallón

El Farallón is a rock wall located in the Las Lomas farm in the community of Cedros de Sandillal in Cañas, which has a large number and variety of petroglyphs made by



pre-Hispanic cultures, who settled in the area between first and ninth centuries. It is approximately 50 m long and 30 m high, but only has engravings in an area of 20 m in length by 7 m high. The realistic and abstract figures include depictions of human beings and animals such as monkeys, birds, fishes and iguanas. The drawings also feature figures such as spirals, simple and concentric circles, lines and triangles.

This site is the most important in the country due to the quantity and preservation of the petroglyphs and is considered unique in Central America. It was declared and incorporated into the Historical and Architectural Heritage of Costa Rica, according to Executive Decree No. 27486-C of December 17, 1998.

#### Old Casona, Hacienda San Luis

The manor house is located in what was formerly the San Luis farm, a property that had been consolidated since the end of the 19th century by Bishop Luis Leipold, who also founded the first school in Cañas in 1846.

It is a huge mansion built in cream-colored cedro wood, with brown door and window frames, in 1951.

With two levels of construction, it has large overhanging corridors with railings; six offices are located upstairs and two offices downstairs. The walls are made of shingles and the ceilings are made of boards; the floors are also wood. It does not have a system of eaves and the roof is made of sheet metal with six slopes. It is in good condition.

Over time, the building has undergone changes and modifications that have altered its original state.

It was declared to be of Historic and Architectural Interest in 1994.

## Landmark buildings of Cañas





The Luis Léipold Herberth School has historical, cultural and emotional value for the inhabitants of the community of Cañas. The building has become a landmark and an image of belonging and identity for the inhabitants of Cañas. It uses a similar layout as schools throughout the main towns of the canton, established by the illustrious architect José María Barrantes.

The current school was built during the administration of Otilio Ulate around 1955.

In Costa Rica, the construction technique of wood with skirting was used because of the ease of labor, the country's forest wealth and the great versatility of the material.

Declared and incorporated into the Historic and Architectural Heritage of Costa Rica in 2007.

micostaricadeantano.com



## Landmark buildings of Bagaces



#### **Cañas Central Church**



The catholic church of the canton of Cañas, Guanacaste, amazes visitors from Costa Rica and abroad with its multicolored mosaic facade. Located on the east side of the Central Park.

The church was decorated with tiles in a mural designed by Otto Apuy.

Otto Apuy is one of Costa Rica's most recognized artists. He participates in what seems to be almost all artistic media (sculpture, painting, drawing and, as you will see below, mosaics).

The façade and the multicolored tower of the church of Cañas were made with the trecandis technique. It consists of breaking the ceramic blocks and then using the pieces to create a work of art based on a design – in this case, an abstract one.

Apuy and a group of collaborators restored an area of 40 square meters corresponding to a section of the façade and the church tower.

To give shape to his creation, the artist used 80,000 ceramic fragments in colors such as white, blue, green and brown.

"The mosaic is a material that refracts light. As the direction of the sunlight changes throughout the day, the people who observe the work will perceive different visual effects depending on the time of day," explained the artist. Abstract and geometric shapes in the design of the work enhance the visual games that delight the viewer.

More information here



### Casa de la Cultura



The building of the Casa de la Cultura of

Bagaces was declared of Historical and Architectural Interest, according to Executive Decree No. 17988-C, published in Issue No. 7 of La Gaceta No. 33 of February 17, 1988, of state character.

The old Rafael Yglesias School in the city of Bagaces, Guanacaste, is an architectural work that is representative of the rural school infrastructure, typical of the architecture of the 1930s.

The Cultural Management Office is located in this building and is supervised by Nicolás Guevara, cultural manager of the Municipality of Bagaces. This program, which promotes the artistic and cultural development of the canton of Bagaces, has hosted activities such as photo galleries, rap battles, history talks, literary meetings, artistic and cultural workshops, among others.

## • The Guanacaste quijongo



Bagaces is the land of quijongueros. The quijongo guanacasteco is an arched instrument of African heritage

composed of a wooden stick, a wire that works as a string, a jícara that resonates and a small wire that is plucked to emit the sound.

Bagaces has been home to this traditional and characteristic instrument of the Guanacaste culture. Among its most renowned teachers we find Don Felipe Quirós Quirós (+) and Eulalio Guadamuz, who were significant pillars for the creation of the "Teaching Guide for the construction and use of the quijongo guanacasteco".

#### Eulalio Guadamuz Guadamuz

A resident of Bagaces, he learned to play the quijongo guanacasteco at the age of 14, when he worked on a large cattle ranch. He is currently the greatest exponent of the instrument in the canton of Bagaces,



and a winner of the National Prize of Traditional Popular Culture 2014.

Bagaces is the land of quijongueros. Recently, the master quijonguero Eulalio "Lalo" Guadamuz Guadamuz was awarded with the National Prize of Popular and Traditional Culture 2014 and is the main exponent of this instrument in the canton of Bagaces, and is a resident of the community of Llanos del Cortés.

## Murals





Este proyecto tiene como objetivo el rescate de espa-The objective of this project is to preserve public spaces and beautify them through art and citizen participation, as well as to foster a sense of cultural roots among the citizens, by reflecting characteristic elements of the canton of Bagaces in the artistic works.

A total of six murals have been made, with the support of local businesses and citizens of the canton of Bagaces, with the aim of beautifying our canton with elements that strengthen our cultural identity. These murals show our commitment to art and culture as a key driver of tourism and economic development, which can position Bagaces as a canton that is a cradle of art that is recognized by its multicolored murals.

The murals also contribute to citizen safety and healthy coexistence through art and culture, creating spaces for recreation and reflection on identity issues.



## Culture in Bagaces

#### Felipe Quirós Quirós

Coming from a family of quijongueros, Don Felipe Quirós kept this tradition alive, having inherited it from his father, Cristóbal Alvarado, which in turn was passed on by his grandfather Pedro Cano.



He learned to make the instrument at the age of 13. His contributions are preserved in the "Teaching Guide for the construction and use of the quijongo guanacasteco".



<u>mcj.go.cr</u>

Construction process of the Guanacaste quijongo

Personajes de Bagaces



**Medardo Guido Acevedo** was a folklorist, writer, songwriter and teacher who dedicated his life to preserving the culture of Guanacaste. He received the National Prize of Costa Rican Popular Culture from the Ministry of Culture in 1995 for his work, of which perhaps the most iconic is the melody of "Espíritu Guanacasteco".

He was born in Liberia but lived his childhood in Bagaces. Since then, he has dedicated his heart and soul to preserving the canton's folklore.

As a tribute to his legacy, the Office of Cultural Management of the Municipality of Bagaces and the sculptors and artists of Mano y

Arte Decoración got down to work and built an almost identical sculpture in honor of Don Medardo.

The work is located in the Medardo Guido Central Park in Bagaces.



Read more here <u>Publications</u>



**Tomás Guardia Gutiérrez** was a Costa Rican soldier and politician, born in Bagaces on December 16, 1831. He governed Costa Rica in two non-consecutive periods: the first between 1870 and 1876; the second as de facto president from 1877 until his death in 1882.





In the area, there are a number of artistic and musical groups and key players who can greatly enrich your travel experience and often feature in the festivities and activities of the cultural agendas in the different towns. These include:

#### People

#### Rafael Ángel Zúñiga (Liberia) known as "Pellejo e Lora"

A pure Guanacaste figure, authentic as the jícaro llanero and spicy as the sun on the jaragua of the plains. Pellejo e Lora is a character that takes us to the eternal Guanacaste, full of color and joy, full of emotions with bombas and retahílas.

When asked to recite a retahíla, he doesn't think about it, he just concentrates and begins a sustained and rapid narration, speaking from memory for over a minute.

## Pellej<sup>o</sup> e Lora

The nickname is due to the fact that in the 1960s, watching a television series, he noticed that the men flew and he got the idea of getting some green wings and taking off himself. The result was a broken, swollen hand. In the distance, the owner of the Liberia mill, Lauro Obando, shouted at him: "Pellejo e' lora, gran tal por cual", and the name stuck.

#### **Marielos Jiménez (Bagaces)**

Constant efforts to uphold the popular traditions of Guanacaste are a common thread over the course of her career as a narrator and storyteller, a maker of carvings and stories that pass mouth to ear in Guanacaste just like the fresh wind in this hot land. She is a cook, a mother, a poet of retahílas and a talker, and whether she's in her kitchen or on her patio, her charisma is unmatched.



#### Singers and songwriters

Important musicians have created unparalleled music for the public to enjoy, with the most prominent including:





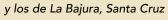


## **Musicians**



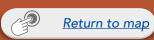
Urbina







## Cultural Groups

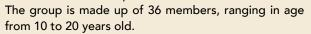


## Folk dancing groups

#### Cañas

#### Caña de Azúcar Folk Projection Company

The Caña de Azúcar Folk Projection Company, from Cañas, Guanacaste, was created in 1992, with the aim of strengthening the cultural identity of the Guanacaste people under the direction of Georgina Acevedo, folklorist and cultural promoter.

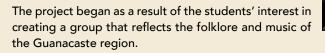




ginacevedo39@gmail.com / canaazucarcr@hotmail.com

#### **Corobicí Musical Ensemble**

The folk dancing and musical ensemble of the Universidad Técnica Nacional, Sede Guanacaste, was started in 2015 with the aim of bringing a variety of music to each of their exhibitions.





erobles@utn.ac.cr / eri14cr@gmail.com

#### Bagaces

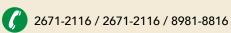
#### Alma Llanera Marimba Ensemble

The marimba ensemble is the legacy of a previous group directed by Professor Medardo Guido Acevedo and formed by marimba players such as Matias Palomino (father), Matias Palomino (son) and Eulalio Guadamuz. In their honor, the group has kept the same name, continuing their legacy for more than 30 years.

Its young members today include Solimar Guevara, Alonso Herra, Javier Matarrita, Edgar Leal and Nicolás Guevara, whose purpose is to perpetuate the legacy and music of Guanacaste composers.

#### Alma India

Alma India, the premier folk dancing group from Bagaces, Guanacaste, was founded in 1976 and directed by Mayela Ordóñez Delgado, Sandra Zamora Alvarado and Pedro Ordóñez Delgado.





#### The Bagaces Philharmonic

The Filarmonía de Bagaces is a project promoted by a group of music lovers who have laid the foundations and have created a group with the aim of becoming a Concert Band of our own canton, in order to delight our people with regional, national and international repertoire through concerts and activities of high artistic quality.

#### La Cruz





Raíces cruceñas





Bejarano Cubillo Mascarades



Folkloric group of the Salvador Villar School



## Cultural Groups

indirajimenez11@gmail.com











Folkloric group «Añoranzas de mi Tierra»



Ensamble Cruceño



## La Cruz

BEACHES Northern Guanacaste

Several of Costa Rica's most beautiful beaches can be found along the Pacific coast of Guanacaste. According to the National Geography Institute, there are more than **200 km of total coastal sands** in the province, comprising 139 beaches with a wide range of scenic beauty.

Unspoiled beaches, islets and beautiful bays surrounded by tropical dry forest and an abundance of wildlife are minutes away from modern hotels, gourmet restaurants and marinas.

More than an opportunity to soak in the sun and swim in the warm waters of the Pacific Ocean, they also provide **excellent sport fishing, world-class diving, surfing for all levels**, and a long list of other marine activities.

## La Cruz Beaches



## Playa Conventillos

We found the border beach between Nicaragua and Costa Rica located in La Cruz de Guanacaste.

It is about Conventillos, if the visit be very careful, lest it begin in our country and end in the territory of the northern brothers without ID or passport.





## Playa Puerto Soley

Located at the northern end of Guanacaste, in the beautiful and wide Salinas Bay. It is a very popular beach among residents of the nearby town of La Cruz. It has moderate waves and soft sands. It is famous for its sunsets, which invite you to take a walk and contemplate the majesty of the bay, where Isla Bolaños is located.

<sup>)</sup> goplaya.cr/es/playa/soley

# CO Playa Papaturro

Return to map

Located in Bahía Salinas, Papaturro is known for its strong wind. This has made it a favorite among kitesurfers, along with its neighbor, Playa Copal. Papaturro is a brown sand beach with few stones.



## Playa Corona

Playa Corona is part of the Cuajiniquil area of the province of Guanacaste. It is a beautiful white sand beach with a crystalline and turquoise sea.

Corona is a pristine spot, with some trees offering shade along the coast. You should choose the right time of the year to visit, as the area is windy during the summer. There is less wind in the winter, so it is recommended to visit the beach during the morning in June and July.

goplaya.cr/es



of the attractions of this beach.

goplaya.cr/es/playa/copal



## Playa Rajadita

It is located next to Playa Rajada in Salinas Bay. The difference is that Rajadita is a smaller beach, difficult to access and even more untouched.

To get there, you'll have to travel along Playa Rajada at low tide and walk over the huge rock formations. It is covered by intermediate vegetation and its waves are gentle.

In front of the beach, there is a huge stone that decorates the landscape and contrasts with the turquoise color of the water.

goplaya.cr/es/playa/rajadita

38



## Playa Jobo

El Jobo is a beautiful white sand beach located in La Cruz de Guanacaste. It has a gentle and pleasant swell for swimming, which combines with the turquoise color of the sea and the trees that surround the edge of the beach. Its crystal-clear water lends itself to snorkeling.

goplaya.cr/es/playa/el-jobo-bahiasalinas

## Playa Coyotera

It is a wide beach, located opposite Isla Bolaños. The island can be visited in boats or kayaks.

Photo: Ecolodge

During the windy months, it is an excellent spot for windsurfing. It is ideal for resting, hiking and horseback riding, as well as for exploring other nearby places on mountain bikes.

Dplayascostarica.info/playas/playacoyotera/

Photography: goplaya.cr



## Playa Bahía Junquillal

If you want to be surrounded by nature in an environment of total tranquility, Bahía Junquillal is your beach. The white sand blends with the turquoise tone of the sea and the tranquility of the waves. This beach belongs to the Bahía Junquillal Wildlife Refuge, so don't be surprised if you are greeted by a pizote or hear the imposing sound of howler monkeys in the distance.

goplaya.cr/es/playa/bahia-junquillalguanacaste



## Playa Pilas

waves.

## La Cruz Beaches





This windy brown sand beach is located in Salinas Bay in La Cruz de Guanacaste. Playa Copal has gentle waves and few rocks, but its main feature is the strong breeze, which has made it better than most other spots in Costa Rica for a few uncommon sports. In recent years, kitesurfing has become one

Playa Rajada

Rajada is a place of incredible, pristine beauty. It is a white sand beach with lush vegetation, few rocks, crystal clear water, picture-perfect views and gentle waves, perfect for a dip in the sea or snorkeling. It is undoubtedly one of the best beaches in Salinas Bay, Guanacaste.

goplaya.cr/es/playa/rajadaguanacaste



Located in the community of El Jobo, it is a beautiful pebble beach with moderate

Playa Cuajiniquil

Playa Cuajiniquil is located on the Gulf of Santa Elena in Guanacaste, and stands out for the robust vegetation that surrounds the entire beach. The gray-sand beach has few stones and a gentle swell that combines with the beautiful turquoise color of the water. It is surrounded by the Río Cuajiniquil and a mangrove swamp that attracts different species of birds. This mangrove allows plankton to accumulate around the beach and the phenomenon of bioluminescence to occur at certain times of the year.

https://goplaya.cr/es/playa/cuajiniquil

39







100

The Santa Elena Bay Marine Management Area is located on the northern coast of the Santa Elena Peninsula, in the district of Santa Elena, canton La Cruz, province of Guanacaste. It was identified as a Site of Conservation Importance through an analysis of biological representativeness and threats which sought to identify "conservation gaps" in marine environments.

The area defined as the Santa Elena Site of Conservation Importance covers an area of 727.91 ha and includes Santa Elena, Lucas and Matapalito Bays.

The objective of the Marine Management Area is to guarantee the conservation of marine biodiversity and create a sustainable flow of natural products and environmental services in collaboration with the communities.

Most of the coastline of the Santa Elena and Matapalito Bays is made up of fine sand beaches, except in Estero Grande, where silt and sand predominate. There are small sections such as Pochote and Sortija points, where rock formations crop up. The bottom of Matapalito Bay consists of sand and coral rocks in its shallowest part, and seabed and submerged rock in its deepest part.



40



## Playa Escondida-Islita

This small beach is located between the National Wildlife Refuge and Playa Corona. It is known for its gentle waves, making it ideal for families.

playascostarica.info

A



### Playa Manzanillo-Bahía Salinas-La Cruz

The gray sand of this beach is intermingled with stone. Manzanillo de La Cruz has gentle waves and little vegetation.

Be careful, as there are more than three beaches with this name and this may not be the one you are looking for.

goplaya.cr/es/playa/manzanillo-<sup>9</sup> guanacaste



It is a beautiful beach located next to the Junquillal Bay Wildlife Refuge, a conservation area that belongs to La Cruz de Guanacaste. A few stones separate this site from its neighboring beach, but the difference is marked.

Toyosa is a spot with a crystal clear and calm sea, surrounded by trees that offer shade.

goplaya.cr



Playa Sortija

This beach is located in the Santa Elena Bay Marine Management Area. It is known for its fine sand and crystal clear waters.



Playa Matapalito

Es una playa de arena fina y rocas coralinas, This beach, with its fine sand and coral rocks offers crystalline waters with green and blue tones. It is located in the Santa Elena Bay Marine Management Area.

## La Cruz Beaches

Playa Toyosa (Monstrencal)

Playa Blanca

A picture-perfect white sand beach located in Junguillal in Santa Cruz de Guanacaste. This hidden spot combines beauty with crystal clear water and shady trees. A short jungle trail must be crossed to enjoy Playa Blanca, but it is well worth it.

<u>goplaya.cr/es/playa/blanca-</u> junguillal

Playa Nancite

For several months of each year, Nancite hosts one of the most wonderful natural phenomena of our country. An average of 175,000 turtles arrive annually at this beach in Santa Rosa National Park between August and December. At Playa Nancite, there is a house for the National Park rangers, who permanently monitor the park to prevent egg plundering and provide information about the park's restrictions.

Splayascostarica.info/playas/playa-

nancite/

## La Cruz Beaches



## Playa Naranjo (canton of La Cruz -Liberia)

Playa Naranjo, better known as Roca Bruja, is almost a legend in Costa Rica. It's a surfer's paradise. The beach is part of Santa Rosa National Park.

In summer, you can reach Roca Bruja with a 4x4 vehicle by an extensive and complicated stone road. Then, you will have to walk along a path full of dry trees. where you are likely to find more than one deer or iquana.

#### goplaya.cr/es/playa/naranjo



## Playa Nascacolito

Nascacolito is as beautiful as it is calm. If you ever want to take a break in solitude, somewhere where the waves are barely perceptible, this beach will fulfill all your desires.

It is easy to compare this place to a painting with beautiful shades; the beach offers every shade of blue, which blend with the white sand. These are intense colors that nature shows to the visitor.

S goplaya.cr/blog/playa-huevos-ynacascolo

42



## Playa Cabuyal

A literal paradise. This is a place where you'll find white sand, turquoise water and a landscape full of huge mountains. Although there is an intermediate swell, this doesn't prevent you from swimming or even snorkeling in some sectors of the beach. On the shore, the trees provide shade and provide a beautiful touch to the already extraordinary landscape. Cabuval is located a few kilometers from Liberia.

#### goplaya.cr/es/playa/cabuyal

Playa Huevos

There are two hypotheses about why it

was given this name, which means "Egg

Beach". The first is that it comes from a

couple of rocks near the beach that are

shaped like two eggs (they really do). The

second theory is that turtles used to lay

their eggs here many years ago and left

There are some incredible caves that can

be visited by just walking a few meters


from the coast. These stones, thousands

of years old, make it possible to cross from

their eggs under the white sand.

one side to the other very easily.

goplaya.cr/blog/playa-huevos



Return to map

## Playa Zapotillal (MINAS)


Zapotillal or Minas is a beach that is still quite unspoiled, despite its enormous beauty. It has white sand, gentle waves and few rocks.

goplaya.cr/es/playa/minas-bahia-delos-piratas-guanacaste

## Playa Virador

A picture-perfect white sand beach with few stones and gentle waves. However, getting there will take some work, as you will have to descend a path with 780 steps. The effort is sure to pay off. Playa Virador is located in the Gulf of Papagayo, a place that combines nature with endless beauty. Don't give up! Come and visit this incredible beach.

Soplaya.cr/es/playa/viradorpapagayo-guanacaste



## Playa Blanca

A white sand beach with soft waves and robust vegetation located in the Gulf of Papagayo. These characteristics, along with a few rock formations, make it an ideal natural pool to relax, in contact with nature. However, you'll need a bit of an adventurous spirit before visiting, as you will have to overcome a long path with 702 steps - quite an adventure!

goplaya.cr/es/playa/blanca



Playa Prieta

This small beach is located to the south of Pan de Azúcar, with a rocky stretch separating the two. It has calm waves and abundant coastal vegetation. To the south is Punta Prieta and Chocoyas Island, which is a special natural attraction amidst the surrounding landscape. These natural features separate the beach from nearby Playa Penca.

Soplaya.cr/es/playa/prieta-flamingo**guanacaste** 

Photography: goplaya.cr



## Playa Nascacolo

The beach has clear water and gentle waves, perfect for swimming, hiking and diving. The beach is a favorite among tourists who travel in boats from different nearby hotels or other water transportation companies. Its unquestionable beauty makes Nacascolo a perfect corner of the North Pacific to walk along the seashore and enjoy the small estuary that is located at its southern end.

https://goplaya.cr/es/playa/nacascolo



Playa Manzanillo

waters.

The beach is surrounded by tropical forest, as well as a nearby mangrove swamp.

## Liberia Beaches

## Playa del Jícaro

This beach is very popular for boat tours and has an impressive scenic beauty.

quebuenlugar.com/lugares/playa-<u> panama-golfo-de-papagayo/</u>

It is about one kilometer long and has very little swell so it is suitable for swimming. The light gray sand contrasts with the blue

Playa Iguanita

Just getting to this remote spot by car is an adventure. After making your way along a long dirt road surrounded by huge cattle farms, you will arrive at the Iquanita Wildlife Refuge. There, you can enjoy a beach of gray sand, few stones and gentle waves, fringed by ample vegetation. The site is still not frequently visited by tourists.

https://goplaya.cr/es/playa/iguanita

## **Carrillo Beaches**





## Playa Arenilla

Playa Arenilla, located in Papagayo, Guanacaste, is a place of golden sand with very soft waves, where the surrounding mountains give it a private and paradisiacal touch. The beach is quite clean and has just a few rocks. Arenilla is an ideal place to relax or enjoy a swim in its calm waters.



Playa Panamá

This wide bay with fine sand is surrounded by brazilwood, manchineel and mostrenco trees. It has a low swell, with a small mangrove swamp in the Rocha Estuary. The beach is very popular for swimming, resting, hiking and camping. It is frequented by families who like to take in the beauty of the maritime landscape that extends to the white beaches located on the other side of Culebra Bay.



## Playa Ocotal

This beach is located on an inlet bounded by hills, with gravish sands and low waves. It is ideal for swimming, sunbathing, and water sports such as diving and sport fishing that are offered at different points in the region. The high parts of the adjacent hills boast magnificent views of the entire Gulf of Papagayo. This beach has been awarded with the Ecological Blue Flag.

<u> ) goplaya.cr/es/playa/ocotal</u>



## Playas del Coco

Of all Costa Rica's many beaches, Playas del Coco is one with tradition behind it. It is located in a bay with little swell and is very suitable for bathing and safe anchoring of boats. It has grayish sands that extend for almost three kilometers. Playas del Coco has a wide range of services that allow you to enjoy all kinds of recreational and sports activities, including sport fishing, scuba diving, boat rides, etc. It is ideal for hiking and horseback riding.

goplaya.cr/es/playa/el-coco



shade around it.





## Playa Hermosa

Located a few minutes away from El Coco, it is a much less frequently visited than its neighbor, remaining an attraction for those who are looking for some peace and quiet. With its light gray sand and only a few stones, it's a beach for swimming in gentle waves, enjoying a walk or just lying under the palm trees that provide shade at the edge of the beach.

Sgoplaya.cr/es/playa/hermosa-elcoco-guanacaste



## Playa Buena

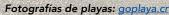
There are plenty of reasons to visit Playa Buena in Papagayo. Right next to the Occidental Papagayo hotel, head down a 400 m cobblestone path, which will take you to a good-sized white sandy beach and turguoise sea, with trees on the shore that provide shade and barely perceptible waves. Just watch out for currents.

goplaya.cr/es/playa/playa-buena-Photography: goplaya.cr

## Playa Calzón de Pobre

Playa Calzón de Pobre is just as peculiar as its name, which means "poor man's underwear". It is a small spot located in Carrillo, Guanacaste, but it has everything you need to relax: white sand, crystal clear water, gentle waves and few rocks. Before entering the site, a security guard will ask you for your information, part of the protocol for a tourism complex that is being built nearby.

S goplaya.cr/es/playa





## Playa Azul - Jurel

Olive-black and blackish-gray sand beach, with navy-blue waters. This bay type beach extends over a length of 177 m, representing little danger for bathers at low tide. We can observe promontories covered in plant life, platforms and reefs that offer the possibility of free diving. Rich vegetation grows along its coastline with excellent countryside scenery. It has a dock and is an anchorage for boats.

Beach aimed at fishing tourism. Sgoplaya.cr/es/playa/azul-pez-vela



## Playa Guacamaya

full of little islands.

rest. culebra-quanacaste

## **Carrillo Beaches**

## Playa Matapalo

Playa Matapalo is located in Sardinal de Guanacaste, one of Costa Rica's few fivestar Blue Flag beaches. This spot offers gray sand and crystal-clear water. The sea is calm, perfect for taking a dip with the family. There is not much vegetation or

Playa Danta

Its scenic beauty can be appreciated from the entrance, when you cross a path with a small wooden bridge, just before entering this beach of light gray sand, soft waves and few stones. The place combines nature with crystal-clear water and lots of vegetation. From Playa Danta, you can see the Pitahayas and Santa Catalina islands. The latter site, about nine kilometers away, is a favorite site among divers in this part of the coast.

This beach is located in Culebra Bay and is empty for most of the year since the route to the beach is in quite a bad state (only accessible by 4x4), though visitors can also reach the beach by boat and enjoy the beautiful scenery

In Guacamaya, the sand is light gray and the waves are very gentle. On one side of the beach, there are some trees that provide shade. The sea feels untouched and pictureperfect, perfect for snorkeling. Guacamaya also lends itself to a peaceful swim or a quiet

goplaya.cr/es/playa/guacamaya-bahia-

Playa Guacamayita

Small and crystalline, as beautiful as it is hidden. The small beach with light gray sand offers a calm sea, perfect for snorkeling and swimming.

Vacations can take many forms, but there's nothing like being in an isolated. untouched spot with shade on one side.

Soplaya.cr/blog/ruta-de-playasvirgenes-en-papagayo

## **Carrillo Beaches**

<u>Return to map</u>



Playa Zapotal

This beautiful light gray sand beach and calm waters is situated away from the noise of the city, ideal for a relaxing vacation.

<u>municarrillo.go.cr</u>

# Papagayo Tourism Pole

## (PTGP)

The Gulf of Papagayo Tourist Pole (PTGP), located in the north of the Costa Rican Pacific region, manages an area of scenic wealth, with beaches of light sand, a calm and crystalline, a dry tropical forest on land and diverse ecosystems on the coast and at sea. This, together with its cultural heritage, provides it with the greatest potential of any tourism region in the Central American isthmus. As a special zone, it is governed by a special regime due to the significance and strategic importance of the project for the country. The Gulf of Papagayo and its coastline is the focus of a tourism project administered by the Costa Rican Tourism Board. Several high-end hotel chains and real estate developers operate here and plan to turn the region into a model tourist center where the natural environment and commercial development can coexist. Among the most popular destinations in the Gulf of Papagayo are Playa Ocotal, Playas del Coco, Playa Hermosa and Playa Panama. The Papagayo Peninsula is the most developed area in the gulf region.

The Papagayo Tourist Pole offers tourists some 17 unique beaches with calm seas in a space of just 2,000 hectares (26.33 km of coastline with an approximate area of 15,120.951.96 m<sup>2</sup>, a little more than 1,500 ha). It's an ideal place for a family trip, a place with clear water that's perfect for diving, water sports, and observing the beauty of the marine environment of Culebra Bay. It's a place for resting under the shade of the trees and walking through primary forests, catching glimpses of the fauna and endemic species.





The largest tourism project in Central America emerged as a dream that involved several struggles, but today it has finally become a reality and an expression of hopes for a better future in Guanacaste and Costa Rica.

## All-inclusive hotels and lodging in Papagayo

#### Looking for an all-inclusive hotel in Papagayo?

Twelve resorts and commercial operators are part of the Tourism Pole, including hotels such as Four Seasons, Andaz Costa Rica Papagayo, Papagayo Golden Palms Resort, Secrets Papagayo, Papagayo Hotel and Villas, Occidental Grand Papagayo, Planet Hollywood Resort, Hilton Papagayo Costa Rica Resort & Spa, Casa Conde del Mar, El Mangroove, and Vista Bahía. The pole also includes Marina Papagayo S.A., which opened in December 2008, and the Hacienda Blu Beach Lounge Restaurant & Grill.





## Gulf of Papagayo Tourism Pole (PTGP)

1.

2.

3.

4.

5.

6.

8.

9.

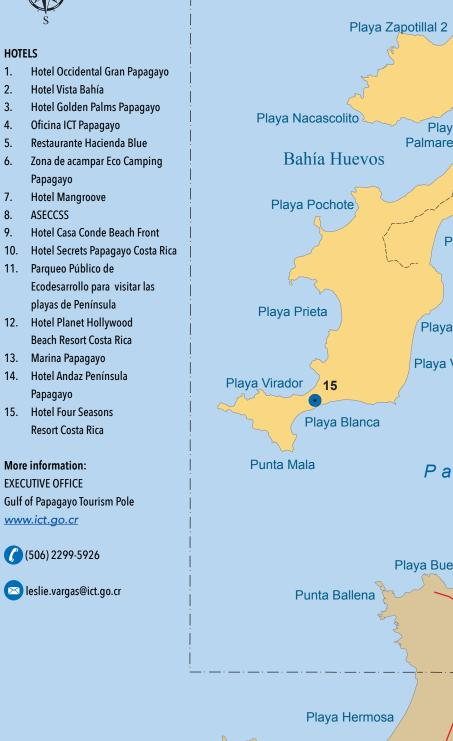
B <u>Return to map</u>

## Map - Gulf of Papagayo Tourism Pole (PTGP)

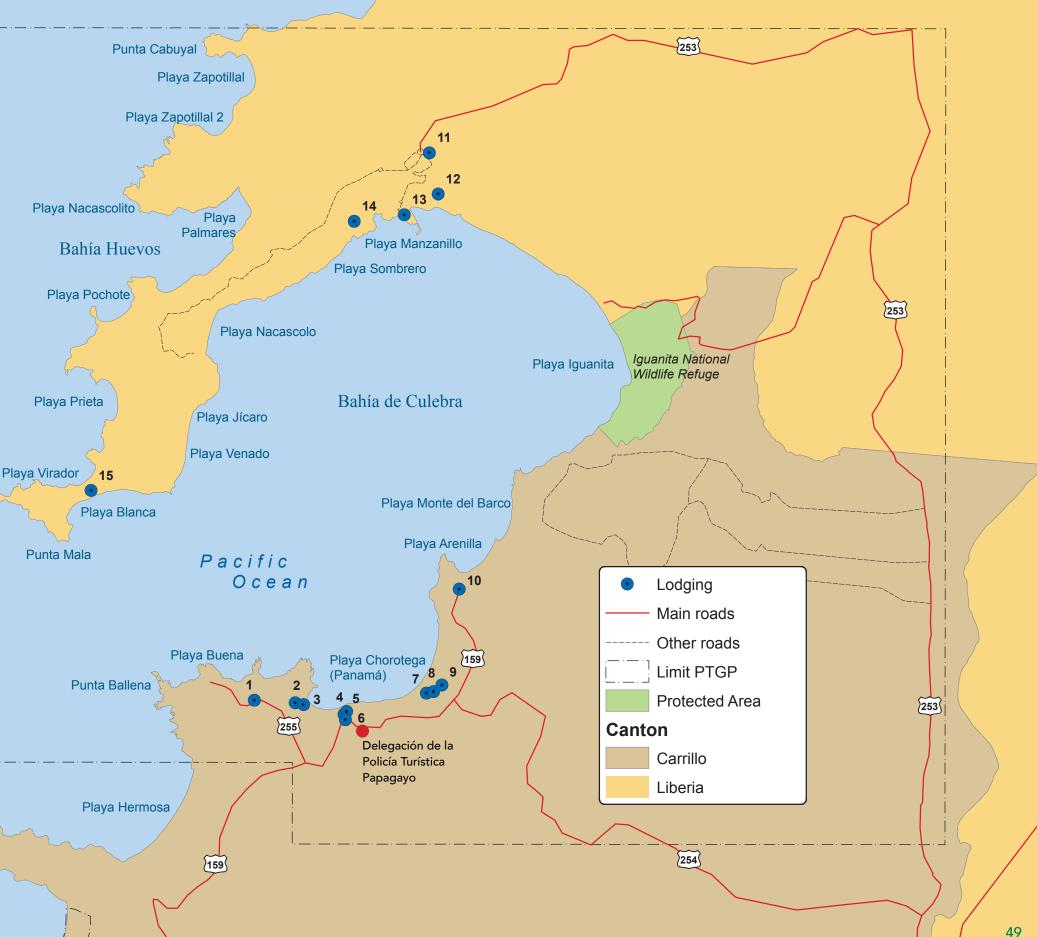












#### Hotels - Gulf of Papagayo Tourism Pole (PTGP) ( A Return to map

## Hotels - Gulf of Papagayo Tourism Pole (PTGP)



## **Four Seasons** Resort \* \* \* \*

Our unique Costa Rican resort offers privacy and is your starting point for limitless adventures.













Spa and on-site activities.

Ranked among the "100 Best Golf Courses Outside the United States" by Golf Digest magazine, our 18-hole, par-72 Arnold Palmer-designed course.



Lounge area with wheelchair access

Traveling with children? Kids club (with charge)

fourseasons.com







**Hotel Secrets** 

Papagayo

\* \* \* \* \*

This adults-only resort is quiet,

intimate and unforgettable.



## **Hotel Planet** Hollywood

\* \* \* \* \*

At the Planet Hollywood Beach Resort Costa Rica. Guests of all ages will be able to admire objects that belonged to Hollywood celebrities up close.



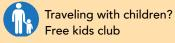






Pets not allowed

Accessible bathrooms and rooms



2 planethollywoodhotels.com







Discover happiness by the beach and take in your fill of natural inspiration in the land of pura vida.













- This establishment has 153 non-smoking rooms
- Themed restaurants.
  - Spa and on-site activities.





202 luxurious non-smoking suites.

Spa and on-site activities.



Pets welcome (dogs only).



Accessible facilities



Adults only.



Hotel Secrets Papagayo

#### Hotels - Gulf of Papagayo Tourism Pole (PTGP) <u>Return to map</u>

## Hotels - Gulf of Papagayo Tourism Pole (PTGP)



## **Casa Conde Beach Front**



Beachfront boutique hotel







## Papagayo **Hotel & Villas**

A small complex of elegant villas with a contemporary feel









Spa and activities at the establishment.

The establishment offers free accommodation for up to 2 children, provided they occupy the same room as their parents or guardians and use the existing beds.





8 fully equipped villas with capacity for 4 to 8 people.





Pets not allowed

Children welcome







## El Mangroove

El Mangroove is a boutique hotel with a unique personality. Surrounded by forest, mangrove and beach.











## **Golden Palms Beachfront**



A boutique hotel, a hidden gem in the North Pacific of Costa Rica.





2

Pets welcome

access

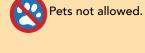
Lounge area with wheelchair

casacondebeach.com

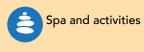




All inclusive



Themed restaurants.



🧑 <u>elmangroove.net</u>



Tours and on-site activities.



Pets welcome (dogs and cats only).



Accessible facilities



Adults and children Cribs not available



papagayogoldenpalms.com

#### Hotels - Gulf of Papagayo Tourism Pole (PTGP) 🔗 <u>Return to map</u>

## Hotels - Gulf of Papagayo Tourism Pole (PTGP)









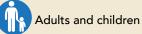


## Vista Bahía **Beach Resort**

Vista Bahia Beach Resort is located on the shores of a quiet, protected bay that is part of the Gulf of Papagayo.

We have 32 non-smoking rooms and two private villas, with a full restaurant, bar and swimming pool.





2 (dogs and cats) Lounge area with wheelchair

Pets welcome

access

vistabahiaresort.com



An excellent place for lunch or dinner at the south end of Playa Panamá. A beautiful place overlooking the beach.







## **Occidental Resort Grand** Papagayo

A magnificent adults-only

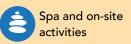
experience in the Gulf of Papagayo.



All inclusive

The hotel has 162 rooms





Pets not allowed





barcelo.com



Your safety and well-being are our top priority. As we face these adopted strict physical distancing measures. It is mandatory to wear unprecedented times, we want to keep you informed on how we are a mask in all indoor common areas to observe the hand washing and responding to the current situation on COVID-19. Please visit the sneezing protocol. link below for our latest resort reopenings, policy enhancements and We are closely following statements by the Centers for Disease our section on general inquiries.

#### Restrictions related to your trip

COVID-19 Alert: Travel requirements are changing rapidly, including those related to pre-travel COVID-19 testing and guarantine upon The well-being of our guests and employees is of utmost importance. arrival at destination.

Please contact the property at least 24 hours prior to arrival to arrange check-in.

Use the information included in the reservation confirmation. Guests should contact the lodgings in advance for check-in instructions. The reception staff will greet you upon your arrival.

In response to the coronavirus (COVID-19), the hotel is implementing additional health and safety measures at this time. Due to the pandemic, businesses within the Papagayo Tourism Pole have



International and local food

facebook.com haciendablubeachclub/

Control and Prevention and the World Health Organization on cases of the new coronavirus (COVID-19), and are complying with the guidelines of these agencies and local health authorities.

<u>https://www.ict.go.cr</u>









Marina Papagayo is located in the Papagayo Tourist Pole of Costa Rica and is surrounded by world-class amenities. Discover one of the most exotic and accessible destinations in the world. A deep water port and year-round safe harbor on the Pacific in the center of the Americas. A seafarer's paradise surrounded by endless adventures and beach pleasures.

<u>Return to map</u>

Located below the hurricane line and protected from the north winds of Papagayo, Marina Papagayo is situated in a naturally protected harbor that offers a precious refuge for all seasons in a nautical paradise, just 30 minutes from Daniel Oduber Quirós International Airport (LIR).

An idyllic stopover point and staging area for epic diving and underwater adventures in this tropical Pacific seascape. Nearby are Isla Malpelo, Isla del Coco, Coiba and the Galapagos Islands.

#### **Five-star services and amenities**

Designed for super yachts of up to 250 feet LOA, Marina Papagayo offers a full range of five-star services and amenities for professional captains and crew.

#### Accommodations

Studio, one- and two-bedroom suites with daily housekeeping.

#### Retail trade

Gourmet market, restaurant, convenience store.

#### **Crew services**

Outdoor swimming pool, gym, lounge, meeting room, laundry facilities.

#### **Services**

Mooring assistance, dock concierge, monitoring, provisioning and bunkering 24 hours a day, 7 days a week.

#### Utilities $\widehat{\phantom{a}}$

Single-phase and three-phase electrical power, wireless, sewage and gray water disposal, and broadband internet.

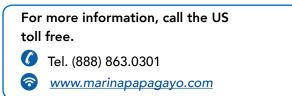
Nearby options include the Andaz Costa Rica Resort by Hyatt and Four Seasons Resort Costa Rica: Forbes' first five-star resort in Central and South America.



Captains and crew enjoy access to the Arnold marina is just 30 minutes from Santa Rosa National Palmer Signature Golf Course complex and seven Park, part of the Guanacaste Conservation Area spectacular, seldom-visited beaches, as well as (ACG) (see protected areas). miles of scenic hiking and biking trails.

For a taste of the local flavor, a mix of small beach Explorers Club. Your expert, naturalist and towns beckons up and down the Nicoya Peninsula. bilingual guides are available for out-of-the-From Malpais and Santa Teresa in the south to ordinary expeditions. Tamarindo and Playas del Coco across the bay, Marina Papagayo is ideally located to keep crews There is a reason why Costa Rica is home to some happy and motivated, alleviating potential leisure of the happiest people on the planet and hosts problems. Explore the eco-lodges and adventure tours at Lake Arenal for fun in hot springs, many happy crews. waterfalls, ziplines, horseback riding, kayaking Costa Rica's two best-known surf spots, Ollie's and ATV tours. (see tours).

Point and Witch's Rock, explode with action; the











The cantons of La Cruz, Liberia, Carrillo, Bagaces and Cañas offer an authentic, personalized experience that provides a window into rural Guanacaste and the Costa Rican essence and identity. The companies involved in the sector operate with a proven commitment to excellence. Guanacaste, with its 10,140.71 km2, is Costa Rica's second-largest province. Its wide and varied relief includes broad plains, imposing volcanoes, plateaus, canyons, river valleys, fast-moving rivers and a coastline full of twists and turns, dotted with gulfs, bays, inlets, peninsulas, points, capes, cliffs, estuaries and islands where tourists from Costa Rican and abroad can fully enjoy its splendid beaches, many of which have earned the Blue Flag.

This area of northern Guanacaste manages to link the beauty of nature with the culture and customs of its rural settings (agriculture, fishing, nature, traditional cuisine and cultural heritage). Rural life in Guanacaste is yours to discover, with its sabaneros, its music and dances to the sound of the marimba, its exquisite traditional food and drinks, bull riding, its Chorotega pottery, its poetry in bombas and retahílas. You can also experience the lifestyle of Costa Rican artisanal fishermen.

See diverse environments full of peace, comfort, coexistence with our customs and traditions, immersed in a wonderful, diverse natural landscape that give the inhabitants of Guanacaste an identity that is unlike any other in Costa Rica or the world.

## La Cruz

Return to map

In the communities of the canton of La Cruz, rural tourism is chiefly offered in the coastal towns, where visitors have a variety of options for different tastes and preferences. There are also villages near La Cruz such as La Garita, Santa Cecilia, Guapinol, Sonzapote, Los Andes, La Virgen, Argendora and Cuajiniquil, among others. The highlands are not to be missed, with their volcanoes such as Orosi and Cacao. The tourist offer here involves experiences unlike those of the coastal regions.

Hacienda el Cenízaro and Tierra Madre Lodge are two excellent examples of rural tourism, combining adventure activities with a peek into local life, showing tourists the daily activities of farmers and ranchers.

Three communities of La Cruz are worth mentioning in greater detail due to the breathtaking landscapes and the local activities that make them unique tourist destinations:

#### 1. La Virgen

This community is located in the mountains, near Lake Nicaragua. La Virgen offers views of the island of Ometepe and its two beautiful volcanoes, Madero and Concepción. This enchanting landscape is located just 5 kilometers from the border with

Nicaragua, with a sense of closeness to the neighboring country. In the community, locals cultivate staple crops while a women's group is engaged in processing these local products. Livestock rearing is also an important facet of the community, with tours incorporating these activities.



### 2. Argendora

This community located in the foothills of the Volcán Orosi offers visitors crystalline rivers and communal and private nature reserves with great biodiversity. The agricultural activities are showcased on model farms that provide a window into our farmers' daily lives.

### 3. Cuajiniquil



This coastal community has beautiful beaches, a great diversity of coastal birds, not to mention whales, dolphins, turtles, and more frolicking just offshore depending on the time of year. The beautiful sunsets, typical of the Pacific coast, are one of the community's greatest assets. Some 90% of the village's 2,000 inhabitants work in fishing. Of these, several have extensive tourism experience guiding sport fishing tours and more rustic fishing experiences.

## **Rural Tourism**



## Cañas



The communities of Agua Caliente and Nueva Guatemala, located in the foothills of the Volcán Tenorio, offer agrotourism experiences for tourists from Costa Rican and abroad.

Visitors to this canton of Guanacaste can enjoy unique rural tourism adventures, such as trails through the volcano, horseback riding, trapiche tours, trout fishing, milking cows, savoring traditional cuisine, and other activities that provide a new perspective on the Guanacaste identity.

Bagaces

Each of the four districts of the canton of Bagaces (Bagaces, Fortuna, Mogote and Río Naranjo), offer activities related to rural life, nature and wellness tourism.

#### 1. Bagaces

Nature tourism is the essence of the Bagaces district since its territory includes the Palo Verde National Park, the Lomas de Barbudal Biological Reserve and the Llanos de Cortés waterfalls. The Casa de la Chola offers exhibitions related to the folklore, customs and traditions of the area.

Link: *Notes that the second s* 



#### 2. Fortuna

The large number of bathing facilities with volcanic hot springs make this a premier destination for wellness tourism, with tourists seeking the area out for relaxation and the medicinal properties of the waters.

Educational, scientific and academic tourism all bring visitors to the region. The options here include tours for schools, colleges and universities with the aim of showcasing the area's clean and renewable power plants, which use solar, wind and geothermal energy.

#### 3. Río Naranjo

Based on rural tourism. The town is home to a great diversity of handcrafted products that come from activities related to agriculture and ranching.

## Liberia

Rural life in Liberia is characterized by a wide range of options. Enjoy the colors of the region's plains and the mountains, not to mention its spectacular, multicolored beaches.

Its rural communities are an expression of country living and a lifestyle that has been internationally recognized as promoting long lives. People here live from agriculture and ranching, keeping their culture alive and preserving their traditional seeds and cuisine, many of which date back to before the arrival of Europeans.

One good example is the community of Curubandé, located in the district of the same name.

The inhabitants of Curubandé are scattered over a large area, with most families owning small plots of land (under 5 hectares), on which they practice subsistence agriculture. Currently,



children are taught from first to sixth grade in the nearby rural school. Basic services include electricity, potable water, telephone service, health services, and public transportation.

Visitors to the community of Curubandé can also witness cultural expressions that show its roots as a farming and ranching town that is typical of the Guanacaste region.

## Carrillo

Rural tourism in Carrillo provides visitors with authentic experiences on agroecological farms, rural communities and organizations that lead conservation, reforestation and agriculture projects. Learn about sustainable and efficient agricultural practices and hydroponic farming and enjoy a lunch prepared with locally grown



## **Rural Tourism**

produce. Experience the adventure of artisanal fishing, spend time with local families, and taste the diverse cuisine of the area. This kind of tourism stands in contrast to sun and beach tourism, where people focus on hotels and other amenities. However, rural tourism focuses on a visitor who wants to experience the authentic local Guanacaste culture.

Tour companies showcase Guanacaste customs, from traditional clothing and a shout that expresses joy (among other things) to the plow and folksongs. In Carrillo, as in the rest of Guanacaste, diners and tourists searching for new flavors will have the chance to savor delectable dishes prepared over a wood fire or in a clay oven: rice and yellow corn, chicken with



annatto, corn biscuits, freshly made tortillas and atol pujagua, a drink made with purple corn. The cooks even showed us how they prepare the clay oven they use to prepare the food.

> Don't wait, come and visit Guanacaste!

## **Diving in Guanacaste**







Costa Rica represents an ideal destination for scuba diving since its tropical climate, along with the extensive Pacific and Caribbean coastlines, allow nature lovers to find extraordinary beauty in its depths. If you have what it takes to discover our fascinating marine world, you'll understand why Costa Rica is one of the main ecotourism destinations to enjoy the exciting adventure of scuba diving. The different coasts of the country await, with spectacular marine landscapes and the incredible biodiversity of the coral formations.

One of the distinctive features of Guanacaste is the Pacific Ocean. There's no need to be a landlubber here, with a diverse selection of water sports for all tastes.

The diving options on offer from operators in Playa Hermosa, Cuajiniquil, Playas del Coco and Playa Ocotal are just an hour's drive from Daniel Oduber Quirós International Airport in Liberia. Other locations, such as Isla Bolaños and Isla Negritos, also offer excellent diving options and astounding marine diversity. These sites are located about one hour and forty-five minutes from the airport. Ideal sites for beginners include: Santa Elena Bay, Fila Playa Blanca and Bajo Meros. From March to November, we recommend visiting the waters of **Punta** Gorda, Bajo Tiburones, Isla Negritos, Isla Cabros and Islas Murciélago, where you can find bull sharks (Carcharhinus leucas) in their natural habitat.

This list from Diving Center Cuajiniquil highlights a few extraordinary sites that offer incredible biodiversity and great diving in the canton of La Cruz.

- (Manta Birostris)
- bull shark (Carcharhinus leucas)
- (Rhincondon typus)
- productus)
- (Ginglymostoma cirratum)



## **Diving in Guanacaste**



## Diving in Guanacaste

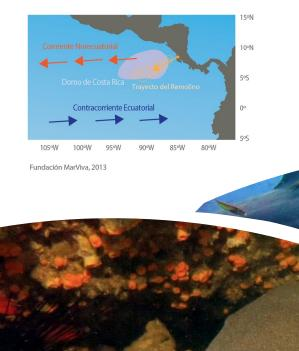


The Islas Catalinas, with their ghostly manta rays that congregate from January to April, and the Islas Murciélagos, populated by bull sharks, remain the two most famous long-range dive sites in Guanacaste. However, many sites are located much closer: Punta Gorda, Bajo Tiburones, Virador and Los Meros are all about 10 kilometers offshore, and a 20-25 minute boat ride, a fairly short trip in dive circles.

#### What is the Dome? Where is it located?

The Costa Rica Thermal Dome (CRTD) is a unique oceanographic phenomenon, formed by the interaction of wind and ocean currents, and results in the upwelling of nutrient-rich deep waters, resulting in higher levels of biomass than in the surrounding tropical waters and making it one of the most productive area in the northeastern tropical Pacific.

It is located to the west of Central America and can measure between 300 and 1000 kilometers wide. The average position of the Dome core is near 9° N and 90° W, in areas outside national jurisdictions. Its diameter and position varies from year to year and over a characteristic annual cycle (Fiedler, 2002).



This oceanographic phenomenon results from the action of winds and ocean currents that vertically displace deep, cold, nutrient-rich waters towards the surface, creating an upwelling zone.

This upwelling mobilizes an enormous mass of water (about 3.5 million m3/s) to the surface.

The cold water mass is located close to 15 meters from the surface, but is much deeper around the CRTD. As they approach the surface, the nutrients in the cold water mass combine with sunlight to produce a large algae growth.

The greater presence of algae, the first step in the food chain, leads to greater food availability for zooplankton, causing a population explosion. This, in turn, is manifested in each link of the food chain, generating an oasis of resources in the sea.

Due to its high productivity, the CRTD is considered an important habitat for several species. The high presence of phytoplankton also leads to an abundance of zooplankton (1), euphausiids (krill) (2), and small squid, which form the basis of several food chains that are essential for migratory species that benefit from the Dome at various stages of their life cycles. These include manta rays, turtles, dolphins and whales, as well as marine predators including large pelagic fish such as billfishes and sharks. Finally, the area also attracts commercially valuable species such as tuna, mahi mahi and squid. Endangered blue whales migrate south during the winter from Baja California to the Dome area to feed, mate, calve and care of the Dome, while hatchlings are transported to for their young, with some staying in the area year-round. the Dome by coastal eddies. Unsurprisingly, the Costa Rican Dome is considered by scientists to be a critical The Dome is also part of the migratory corridor of a habitat for the survival of at least these two endangered population of leatherback turtles that nest in Costa Rica species.

(Shillinger et al., 2008, 2011). These critically endangered turtles leave their nesting beaches in Central America and Mexico and migrate through the area

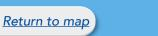
Most equipment suppliers offer certification by internationally recognized organizations such as the To view the companies that have received a Tourism Professional Association of Diving Instructors (PADI). Plan Declaration or those that are affiliated with the ICT, go to to invest about \$300 per week or so for a beginner www.visitecostarica.com certification course.

Make sure that the company you are going to hire has Many also operate one-day mini-courses to get acquainted valid operating permits, risk insurance and the necessary with diving. This course does not lead to a certification, security measures, which are not under the jurisdiction of but does offer a taste of diving, allowing you to know if the ICT. ICT assumes no responsibility in the event that a you want to go even deeper into the activity.

#### **Diving Centers in Guanacaste**

The following Guanacaste dive centers can provide information.

Company	Place	Phone	Web page / E-mail
Centro de Buceo Agua Rica	Tamarindo	653-0094	www.aguarica.net
Buceo Aguacenter	Playa Flamingo	654-4148	www.costarica-diving.com
Deep Blue Diving Adventures	Playas del Coco	670-1004	www.scuba-diving-incosta-rica.com
Diving Safaris de Costa Rica	Playa Hermosa	672-0012	www.costaricadiving.net
Ocotal Diving Resort	Playa Ocotal	670-0321, ext. 15	www.ocotaldiving.com
Reef del Norte	Cuajiniquil	679-1093	minorlara @ racsa.co.cr
Resort Divers de Costa Rica	Playa Panamá	672-0106	www.resortdiverscr.com
Rich Coast Diving	Playas del Coco	670-0176	www.richcoastdiving.com
Centro de buceo Summer-Salt	Playas del Coco	670-0308	www.summer-salt.com
The Edge Adventure Company	Playa Flamingo	654-4946	www.theedgeadventure.com
Diving Center Cuajiniquil	Cuajiniquil	8984-8836 2679-1217	minorlara@hotmail.com www.facebook.com





www.arcgis.com crdome.marviva.net

company is hired.

## **Diving in Guanacaste**

Return to map

## Snorkeling in Northern Guanacaste

**Recommendations before diving** 

- The dive center should be affiliated with one of the international recreational diving organizations such as PADI.
- Personnel must be qualified and trained in rescue diving, oxygen first aid and medical first aid.
- The center must have the maintenance records posted for the equipment and compressors.
- The air in your compressor must be clean.
- The boat must have first aid equipment, oxygen in sufficient quantity and quality, a first aid kit, a staff member trained in first aid and the use of oxygen equipment, drinking water, basic tools and spares, communication equipment, dive flag, an emergency plan written in a manner understandable to all, and a divemaster lifejacket for divers and staff.
- Check the date of the last hydrostatic test of the diving equipment. It must be visible on the tank and must be less than one year old.
- Check the mouthpieces before diving.

ticotimes.net viajar.elperiodico.com facebook.com/centrodebuceo.cuajiniquil



A calm sea with crystal-clear waters is the ideal environment for snorkeling. Guanacaste has no shortage. You will be able to choose between sites close to the beach that allow divers to choose their own route or ones that require taking a boat and going out to sea. Here are some of the best places to dive.

- **1.** San Juanillo: one of the region's best places to see the rich marine life. You can swim out to sea to see tiny blue and yellow fish, starfish and sea urchins. San Juanillo is located on the west coast and the nearest towns are Marbella to the north and Ostional. Nosara and Garza to the south. It is located 17 kilometers from Playa Guiones.
- 2. Isla Chora: almost 1.3 kilometers from Sámara. To get there you will have to travel by kayak or hire a boat. Tours to the island cost around \$40 per person. Note that it is best to visit the island during low tide. According to experts, the best time for snorkeling is during the dry season, because in the rainy season the waters become turbid after heavy rainfall. The island has a guiet white sand beach where the water is calm and another more rocky part with bigger waves.
- 3. Ocotal: located 40 km south of the city of Liberia, a few minutes from Playas del Coco. Its gentle waves make it ideal for swimming, snorkeling, diving or just relaxing. The beach is surrounded by dry forest and protected by hills and rock formations.
- 4. Conchal: it is one of the best known beaches in the province. It has crystal clear turquoise waters, making it the perfect place for swimming and snorkeling. Near the coast you can find a variety of marine life and go swimming with multicolored fish.

# in Guanacaste

- 5. Nacascolo: located in the canton of Liberia in the Gulf of Papagayo. It has white sand, blue and crystalline waters. It has shade along its entire coast because from the plants surrounding the beach.
- 6. Playa Rajada: a beautiful, secluded and small beach that is no more than 1 km long with light sand, a gentle slope and crystalclear blue waters with gentle waves. The beach is surrounded by lush trees of the tropical dry forest, located in Salinas Bay in the province of Guanacaste.
- 7. Playa Bahía Junguillal: the gentle waves, clear water and the long, sandy shore make Junquillal Bay Beach an ideal destination for diving and snorkeling.
- 8. Playa Cuajiniquil: Los Leoncillos, known by locals as Boca Marion, is a hidden-away spot that is ideal for snorkeling.
- 9. Playas del Coco and Playa Hermosa: for beginner divers. It is one of the most visited places by divers, but also by tourists in search of beautiful beaches and sunny vacations.
- 10. Islas Catalina: to see manta rays. These islands are located half an hour from Playa del Coco in the province of Guanacaste and are famous for their beautiful seascape. You will be able to see sea turtles, sea horses, rays and sharks.
- 11. Islas Murciélagos: to see bull sharks. These islands are located on the north of the Pacific coast and are famous for bull shark sightings.
- 12. Culebra Bay in the Gulf of Papagayo: a quiet place to snorkel and enjoy the experience safely.
- 13. Santa Elena Bay Marine Management Area: Punta el Pochote is an ideal place for snorkeling because of the rich marine life present in the area.

Fuentes



guiadeviajeacostarica.com <u>zdeguanacaste.com</u>



Protected Areas



Guanacaste Norte (Guanacaste de Altura) includes three Conservation Areas: **the Guanacaste Conservation** Area (ACG), which was declared a World Heritage Site by UNESCO in 1999. This conservation area includes Santa Rosa National Park, Rincón de la Vieja National Park, Guanacaste National Park (no visitors allowed), Horizontes Experimental Forest Station and Bahía Junquillal Wildlife Refuge.

Two protected areas that belong to the Arenal Tempisque Conservation Area are also found in Guanacaste de Altura: Miravalles National Park and Lomas Barbudal Biological Reserve.

Tempisque Conservation Area, where the Iguanita National Wildlife Refuge is located, also covers part of northern Guanacaste.

The Guanacaste Conservation Area contains four of the five main ecosystems of the tropics: marine/coastal, dry forest, cloud forest and rainforest, representing the only area in the New World to harbor such a diversity of ecosystems.

Guanacaste Conservation Area (ACG)

#### National Parks

Santa Rosa National Park Rincón de la Vieja National Park **Guanacaste National Park** 

Other Protected Areas Horizontes Experimental Forest Station

#### Wetland

Bahía Junquillal Wildlife Refuge

**Arenal Tempisque Conservation Area** Miravalles National Park Lomas Barbudal Biological Reserve

Tempisque Conservation Area guanita National Wildlife Refuge

## **Protected Areas**

Its location on the continental divide and the parks of the Guanacaste Conservation Area make northern Guanacaste a very popular site for birdwatching (with a strong Pacific influence, but also Caribbean species).

The heart of the Guanacaste Conservation Area (ACG) is a single uninterrupted biogeographical block of protected wilderness areas with an area of some 163,000 hectares, which extends from the marine area around the Islas Murciélago archipelago in the Pacific Ocean, through the Santa Rosa plateau to the summit of the Orosi, Cacao and Rincón de la Vieja volcanoes of the Guanacaste Volcanic Range and continuing to the lowlands on the Caribbean side of Costa Rica.

This biogeographic block, which represents approximately 2% of the country and 13% of the province of Guanacaste, is home to approximately 335,000 species of terrestrial organisms, equivalent to 2.6% of the world's biodiversity. In other words, there are more land species in the ACG than in northern Mexico, the United States and Canada combined.

## Santa Rosa National Park





The park allows access to Playa Naranjo, a beautifu beach that is famous among surfers. In addition to the conserving the region's natural heritage, the Santa Ros Sector contains the Casona de Santa Rosa Historica Museum, dedicated to remembering the culture of the Guanacaste ranches, or haciendas, and the historica events of the Battle of Santa Rosa on March 20, 1856.

#### **Main attractions**



**Historic site:** The park contains the Historica Museum La Casona, the stone corrals and the Monument to the Heroes, each of whic provides valuable information.



**Playa Naranjo:** Ideal for visitors who enjo surfing, camping or hiking the trails near the mangrove swamp. Peña Bruja is one of its most renowned features, a world-famou surf spot with spectacular waves for expert only.



**Sector Murciélago:** A perfect area to see the dry forest and enjoy its beaches and trails, a well as the freshwater rivers and mangrow swamps.



**Sector Marino:** With 43 Marine Protected Areas, it has a rich biological wealth of reefs and a variety of fish. Ideal for enjoyin recreational activities such as boat ride diving and surfing.



#### Fusion of history and nature

**S**anta Rosa National Park, located in Guanacaste, S is a World Heritage Site that connects history and nature.

Santa Rosa preserves the only patch of dry tropical forest in Mesoamerica. This ecosystem is characterized by a long dry season (from December to May), with many of its plants losing their leaves during the dry season; water sources are very scarce and mostly seasonal. It is mostly secondary forest with forest patches that are characteristic of the original vegetation of the region. In addition to the conserving its natural heritage, the Santa Rosa Sector includes a wealth of historical, cultural, architectural, archeological and geological components. It is known for the Casona de Santa Rosa Historical Museum, dedicated to remembering the culture of the Guanacaste ranches, or haciendas, and the historical events of the Battle of Santa Rosa on March 20, 1856.

However, the main attraction of Santa Rosa National Park is that it is the only park on the planet where you can find 10 different habitats, including desert forests, oak forests, mangrove swamps, coastal forests, evergreen forests, swamps and savannas, which cover the entire area of the park. It is home to at least 115 species of mammals such as white-tailed deer (Odocoileus virginianus), howler monkeys (Alouatta palliata), whitefaced capuchins (Cebus capucinus), spider monkeys, white-nosed coatis (Nasua narica), agoutis, tapirs, coyotes, peccaries, anteaters, armadillos, jaguars, ocelots, pumas, jaguarundis (Puma yagouaroundi) and bats, as well as more than 10,000 species of insects, 250 species of birds, predominantly the white-throated magpie-jay (Calocitta formosa), the orange-fronted parakeet (Aratinga canicularis), the turquoise-browed motmot (Eumomota superciliosa), the scaly-breasted hummingbird (Phaeochroa cuvierii) and the graycowled wood rail (Aramides cajanea), as well as around 100 species of amphibians and other reptiles such as the famous olive ridley turtles (Lepidochelys olivacea), leatherback turtles (Dermochelys coriacea), rattlesnakes (Crotalus durissus) and the black spiny-tailed iguana (Ctenosaurus similis).

Currently, the Santa Rosa area is the only place in the world with an existing natural population of the tree Ateleia herbert-smithii, one of the few leguminous plants in the world that is wind-pollinated, making it a very particular plant from a biological point of view (Janzen, 1988a).

The park also contains some of the oldest land in Costa Rica, which emerged from the sea more than 85 million years ago.

## Santa Rosa National Park

ful		
he		
sa		1 - Stand W
cal		
he		
cal		
cal		
nd	Hours:	
ich	Everyday from 8 am to 3:30 pm.	
	High season: 8 am - 5 pm.	L
	Historic Museum La Casona de Santa Ros from 8 am to 3:30 pm	sa, everyday
~~~		
oy ear		
of	FEES	
ous		
rts		
	Nationals and residents	¢1.100
	Foreign adult	\$15
he	CR children (2 - 12 years)	¢500
as	Foreign children (2 - 12 years)	\$5
ve	Students	¢500
	Rates for campers per person per day	
	Nationals and residents	¢3.300
ed	Children (2 - 12 years)	¢2.700
of ng	Students	¢2.700
es,	Non resident foreigns	\$19
	Niños	\$9
	Rates + VAT	
	Information Guanacaste Conservation Area (ACG) Sub-regional Office, Liberia. Forest Procedures, Wildlife, Natu Heritage in the Maritime Terrestrial Zone (506) 2666-0630	ural
	Tourist information and general inquiries about Protected A	reas
	() (506) 2666-5051 arg arg.info@sinac.go.cr	
	Cámara Liberiana de Turismo (Calitur)	
	(606) 2668-1045 Calitur@calitur.com results (600 calitur.com results and a second calitor cali	m
15	Cámara de Turismo Guanacasteca (Caturgua)	
(	🕜 (506) 2668-1150 🛛 🖾 mmercadeo@caturgua.com බwww.c	aturgua.com
	More Information:	
	www.sinac.go.cr Costaricainfolink	<u>com</u>
	Download the maps for your tour of the Historic Site	

www.acguanacaste.ac.cr

www.acguanacaste.ac.cr

### Santa Rosa National Park





#### How do you get there?

By car

From San José drive north towards Puntarenas and then follow the Carretera Interamericana to Liberia and continue about 35 km (22 miles) north until you reach the entrance to the Santa Rosa sector, which is on your left.

From Daniel Oduber Quirós International Airport (LIR), follow the road to Liberia and continue about 35 km (22 miles) north until you reach the entrance to the Santa Rosa sector, which is on your left.



You can take the San José - La Cruz - Peñas Blancas bus, the final destination of which is the border crossing with Nicaragua. The bus takes about 5 hours from San José and stops at the entrance of Santa Rosa National Park (Transportes Deldú, +506 2256-9072).



You can also take a flight between Juan Santamaría airport and Liberia, with daily departures on Sansa or Aerobell Airlines. From there you can take a cab or drive to Santa Rosa National Park, which can take approximately 45 minutes.

#### Naranjo Station

An 8 km gravel road from Santa Rosa station leads to Playa Naranjo. The road is only passable during the dry season with a 4×4 vehicle.

#### Sector Murciélago

Sector Murciélago is the northern part of the Santa Helena Peninsula and provides access to multiple beaches, bays and inlets. Other important beaches located in Sector Murciélago are: Playa Blanca (17 km from the camping area) and the bays of Santa Elena and El Hachal.

#### How do you get there?

Travel north on the Carretera Interamericana for about 12 miles after the entrance to the Santa Rosa Sector and turn left towards the town of Cuajiniquil and continue for about 15 km (9 miles) more on a gravel road until you reach the entrance to the Murciélago Sector of Santa Rosa National Park. Since this road is often inaccessible, it is best to stop at the Santa Rosa station in advance to request information on road conditions throughout the park. This route requires a total of 6 to 7 hours from San José.

#### Sector Marino

This protected area consists of 43 hectares with surf spots (Peña Bruja and Ollis Point) and diving around the Islas Murciélago archipelago. This entire sector has strong winds from November to April and approaching by sea is difficult. Boat trips can be arranged from Cuajiniquil and Playas del Coco, Flamingo and other beaches in this area.



The Casona de Santa Rosa Historical Museum is an emblematic piece of Costa Rica's history. During your visit, you will have the opportunity to delve into the most memorable chapters of our people's idiosyncratic history. Take the opportunity to appreciate the scenery that served as the foundation of the historical, cultural and natural legacy of the former Hacienda Santa Rosa.

This museum has an exhibition room with antiques, information and samples from all around Guanacaste Conservation Area (ACG). The trails around the site connect the historic site to the surrounding tropical dry forest, linking history and culture with nature. The museum is open from 8:00 a.m. to 3:30 p.m.





### Casona de Santa Rosa



#### More information:



www.acguanacaste.ac.cr/turismo www.youtube.com

Download here La Casona de Santa Rosa Guide:

www.acguanacaste.ac.cr



### **Protected Areas**



### Lomas Barbudal Biological Reserve

The Lomas de Barbudal Biological Reserve was created on March 5, 1986, to protect noteworthy areas of tropical dry forest, along with sections of shrub and riparian forests. It is known as the Park of Insects due to its immense variety of insects, particularly bees, wasps and diurnal and nocturnal butterflies. There are an estimated 250 species of bees, comprising nearly 25% of the world's bee species, along with about 60 species of moths and more than 60 species of nocturnal butterflies.

Another characteristic that makes Lomas Barbudal a very important wilderness area is the presence, even during the summer, of abundant water sources, such as the Río Cabuyo, numerous streams and natural springs.

The reserve is part of the Tempisque Conservation Area and is located in San Ramón de Bagaces, 18 km southwest of the city of Bagaces, north of Liberia, Guanacaste. According to signposts, it is 6 km from the Pijije junction.

#### **Birdwatching tourism**

If you are a bird lover, the Lomas de Barbudal Biological Reserve and its tropical dry forest offers an excellent potential for bird watching, as it is home to more than 200 species of birds. During your tour, pay close attention and you will see the scarlet macaw (Ara macao), the long-tailed hopper (Chiroxiphia linearis), the turquoise-browed motmot (Eumomota superciliosa), the stub-tailed spadebill (Platyrinchus cancrominus), the olive sparrow (Arremonops rufivirgatus), the red widow or elegant trogon (Trogon elegans), the yellow widow or black-headed trogon (Trogon melanocephalus), as well as the great curassow (Crax rubra), among others.

#### Flora & fauna

Barbudal has several plant communities including the wooded savanna, evergreen forest, riparian forest found along waterways and the area's largest biome, the dry tropical forest. The dry forest is largely populated with deciduous trees, which lose their leaves during the dry season. The most common species here are pochote, indio desnudo, jobo, corteza amarilla, ronrón, laurel, canilla de mula and malacahuite.

The reserve protects several endangered tree species, such as mahogany (Swietenia macrophylla), secoya (Platymiscium pleiostachyum), pochote (Bombacopsis quinata), ronrón (Astronium graveolens), cocobolo (Dalbergia retusa), and cristobál or ñambar (Platymiscium parviflorum), as well as the nance (Byrsonima crassifolia) whose flowers offer an oily resin that bees of the genus Centris use as mortar when building tunnels. The reserve also provides habitat for the splendid golden trumpet tree or corteza amarilla (Tabebuia ochracea), known for the small yellow flowers that cover its bare branches after the first rains.

Mammals are not abundant. However, you can see howler and white-faced capuchins (Alouatta paliar and Cebus capucinus), squirrels (Sciurus variegatoides), numbat (Myrmecobius fasciatus), white-tailed deer (Odocoileus virginianus), raccoons (Procyon lotor), tayras (Eira barbara), agoutis (Dasyprocta punctata), armadillos (Dasypus novemcinctus), coatis (Nasua narica), the fisherman bat (Noctilio leporinus) and a large number of reptiles and fish.

#### How do you get there?

#### From San José:

By car: Take the Carretera Interamericana north

Bagaces. Then turn southeast near km 221 (10 km northwest of Bagaces, 14 km southeast of Liberia) and continue for approximately 12 km to the park entrance. The turnoff for the entrance to the Lomas Barbudal Biological Reserve is signposted (4WD or 4×4 recommended). The Casa de Patrimonio visitor center is 7 km to the south. Consider parking at the top and walking to the visitor center if the road conditions are unfavorable.

You can also take the new Caldera Highway (route 27) to Puntarenas and then follow the same directions along the Carretera Interamericana to the reserve.

There is also a very rough road that leaves from the northwest side of the entrance to Palo Verde National Park. Consult park rangers for current conditions and regulations before embarking on this route.

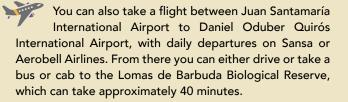
From Daniel Oduber Quirós International Airport (LIR), drive south along the Interamericana Norte for 14 km from Liberia to Bagaces. Then turn southeast and continue for about 12 km to the park entrance. The turnoff for the entrance to the Lomas Barbudal Biological Reserve is signposted (4WD or 4×4 recommended). The Casa de Patrimonio visitor center is 7 km to the south.

#### By bus:



You can take a bus that travels on the San José-Liberia route (which takes about 4 hours), which stops in Bagaces, Pulmitán and Liberia (2222-1650). From there you can either drive or take a cab to the Lomas de Barbuda Biological Reserve, which can take approximately 15 minutes.

#### By plane:





### Lomas Barbudal



#### **Trails, Museums and More**

Taking one of the park's many hiking trails offers the perfect opportunity to enjoy its impressive wildlife. While you're there, why not visit the research station, which houses a wealth of data on the species you'll see? This museum and information center, located in the Heritage House at the park entrance, is a great place to start your journey through the reserve. To appreciate the best of what this place has to offer, plan on visiting between December and April. Your trip should be blessed with clear skies and warm temperatures, avoiding the extremely humid conditions of the green or rainy season.

#### Links



#### Contact:

Tempisque Conservation Area telephone (ACT): +506 2686-4967 / +506 2686-4968





The Jorge Manuel Dengo Miravalles National Park is located in the province of Guanacaste and is the 29th in the country. The area protects species that are endangered in the country, especially felines, jaguars and tapirs. In addition, it protects a significant source of water for the Atlantic and Pacific sides of the country. It was declared as a national park based on its biophysical characteristics, natural resources, and its potential for environmental research and education.

Likewise, this decision will provide a significant boost to sustainable development in the province of Guanacaste, as well as for commercial activities that are linked to caring for the environment.

#### Importance

At 2,028 meters above sea level, the Volcán Miravalles is the **highest volcano in the volcanic mountain range of Guanacaste**. Ascending the massif takes you from the scorching plains of Bagaces to the cool mountain peaks.

Miravalles has a semi-destroyed and inactive crater. However, in the hornillas and Guayabo sectors, lava flows can be seen that are about one million years old. Additional volcanic cones can be found in the surrounding area, including La Giganta, Espíritu Santo and Gota Fría.

#### **Biological wealth**

The slopes of the national park are covered by tropical rainforest. In fact, the entire region contains a wealth of natural water resources. The

### **Protected Areas**



#### Location

It is located in the northern part of Costa Rica. To get

there, you must first go to Bagaces, which is located 194 km northwest of San José, on the Carretera Interamericana. Then continue to Guayabo, which is 30 km north of Bagaces. At the Guayabo-La Fortuna junction, the Miravalles Volcano looks imposing.

Size 4.300 ha



Other cones:





Espíritu Santo 979 m

rivers that begin their courses here drain into the Pacific, Lake Nicaragua and the wetlands of Palo Verde National Park.

The area is also important as a habitat for felines, birds, deer, coyotes, tepezcuintles, peccaries and white-faced monkeys, among many others. It also has a good population of a tree called jícaro danto, which is endemic to the Cordillera de Guanacaste, meaning that it is only found here.

#### Clima

The temperature at the summit varies between  $6^{\circ}$ C and  $9^{\circ}$ C.

### **Protected Areas**

Rincón de

la Vieja National

Park



### Discover the rich diversity of bird fauna in a landscape where Pacific and Caribbean birds converge in a single place, as well as altitudinal migration processes of species with restricted distributions.

Dincón de la Vieja National Park offers a combination of attractions that are unlike anywhere else in the country, making it one of the best destinations for hiking enthusiasts. Its volcanic complex that extends over a mountain range, with rivers that flows into the Pacific and the Caribbean, creates numerous environments and microclimates that different species of birds use to find the conditions they need to survive.

> Rincón de la Vieja National Park is an undiscovered gem in the interior of Costa Rica, home to an incredible combination of volcanic geological wonders and pristine tropical rainforests that spans six life zones. The rich and abundant volcanic activity brings about phenomena such as fumaroles, mud ponds and acid lagoons.



Rincón de la Vieja Volcano 1,895m / 6,217 ft

#### It encompasses nine contiguous craters that dot the national park.

Santa María Volcano, the highest peak, at 1,916 m / 6,385 ftf

#### **Cerro Von Seebach**

This is the most active area. It has a crater with an acidic lake, continuously venting steam and occasional volcanic hiccups.



This set of volcanic peaks are the most active in montezuma) and chachalacas. It is the home of the the Cordillera de Guanacaste, where the greatest tody motmot (Hylomanes momotula), a species volcanic activity occurred during the second half of whose distribution is limited to the high parts of the 1960s. The last major eruption of the Rincón de the volcanic mountain range of Guanacaste. The la Vieja Volcano occurred about 3,500 years ago. All mammals seen in the park include monkeys (whitesubsequent eruptions, have been smaller, including faced capuchins, spider and howler monkeys), numerous historical events dating back to the 16th peccaries, tapirs, deer, raccoons, coatis, kinkajous, century. Over the last 10 years it has been a very skunks, armadillos, anteaters, sloths, pumas, active volcano with phreatic and phreatomagmatic jaguars and many more. Volcanic chimneys and eruptions. The last eruption of this type was in June fumaroles provide a habitat for certain extremophile 2021. microorganisms.

Although you can visit all year round, one of the best time to visit Rincón de la Vieja National Park is during the rainy season (May to November), as this is when fumaroles and boiling mud pots are most active, as well as when hot springs form small streams with very hot water, furthermore, solfataras (containing sulfur dioxide) fill small holes with the constant spread of muddy water.

The crater is closed and has remained so since 2011. You should therefore contact ACG at 2666-5051, for information about its next opening.

The park has a variety of wildlife, such as more than 300 species of birds, including the three-wattled bellbird (Procnias tricarunculata), the crested guan (Penelope purpurascens), the emerald toucanet (Aulacorhynchus prasinus), the blue-throated goldentail (Hylocharis eliciae), the white-fronted parrot (Amazona albifrons), the Amazonian motmot (Momotus momota), the spectacled owl (Pulsatrix perspicillata), the laughing falcon (Herpetotheres cachinnans), the black-faced solitaire (Myadestes melanops), the Montezuma oropendola (Psarocolius

### Rincón de la Vieja National Park

Nearly 50 years of conservation efforts have allowed the park to maintain a healthy and abundant population of unique wildlife. In addition, visitors will



(\* **1** 

Respect the visitin hours of the Park









extraer plantas





RESTRICTIONS

No se permite ingresar bajo el efecto de drogas



have an area for came







# Rincón de la Vieja National Park Rincón de la Vieja National Park <u>Return to map</u>



The name Rincón de la Vieja refers to the legend of a young woman whose lover was thrown into the volcano by her father, after which she became a recluse with healing powers.

The legend probably originated with the local Chorotega indigenous tribe, who believed that



an old witch inhabited the top of the mountain, who was thought to send plumes of smoke into the air when she was angry.

also find mud pools, waterfalls and freshwater lakes with ideal swimming areas for tourist use. In fact, the heat the volcanoes generates is harnessed by one of the largest geothermal electricity generation plants in the world, located right here.



volcanic activity.

El Rincón de la Vieja has two sectors: Las Pailas and Santa María, whose beauties include certain types of

In Las Pailas you can visit the trail of the same name, which leads to the Escondidas and La Cangreja waterfalls (all of high difficulty).

In Santa Maria you can hike along the Sendero Colibrí, visit the cold water pools, the waterfalls of the Bosque Encantado (Enchanted Forest), the hot springs (all of moderate difficulty) and the viewpoint (high difficulty).

### Sector Las Pailas

The Santa María sector was, from the end of the 19th The Las Pailas sector is located in a forest area, and century until 1973, one of the largest haciendas is named after the volcanic features located there, in the area. On the ranch, cattle were raised for which include fumaroles, mud pools and fumarolic meat and milk, and there were plantations of coffee lagoons. and sugarcane. Within this sector is the Casona Santa María, a small exhibition for the public. The How do you get there? From San José: drive north towards Casona can accommodate a maximum capacity of 20 people, with access subject to the availability of administrative personnel. Puntarenas and then follow the Carretera

Interamericana towards Liberia, then keep going for There is also a lookout point, located on a small about 5 km north; here you will take a 20 km road hill behind the Casona de Santa María, an old northwest until you reach the sector. It is advisable to building belonging to the hacienda. From the use a vehicle with four-wheel drive. Driving time from lookout, visitors can see the Volcán Miravalles, the San Jose is about 5 hours. surroundings of the town of San Jorge and the lowlands of Guanacaste near the Río Tempisque. From Daniel Oduber Quiros International Airport

(LIR), follow the road to Liberia and continue for This sector also has restrooms, bathrooms, about 5 km to the north; from there, you'll head drinking water, tables, barbecue grills and wash northwest on a 20 km road until you reach the sector. basins, as well as a large area around the Casona It is advisable to use a vehicle with four-wheel drive. where visitors are allowed to leave their vehicles. Driving time from Liberia to Rincón de la Vieja is about 45 minutes.




### Sector Santa María

### Rincón de la Vieja National Park



### Horizontes Experimental Forestry Station





#### How do you get to the Santa María sector?

From San José: take the Interamericana towards Liberia, then take the route that begins in La Victoria neighborhood, then take the road that leads to the town of Colonia Blanca, where you'll take a left and continue for 25 km. In total, the road to the administration building is 25 km long. Due to the conditions of the road, it is advisable to use a vehicle with four-wheel drive.

From Daniel Oduber Quiros International Airport (LIR): follow the road to Liberia and continue on the same road for about 5 km to the north; from there, you'll head northwest on a 20 km unpaved road until you reach the sector. Due to the conditions of the road, it is advisable to use a vehicle with four-wheel drive. Driving time from Liberia to Rincón de la Vieja is **about** 45 minutes.

#### By bus:

You can take a bus from San José to Liberia, which takes about 4 hours (Pulmitan Liberia, +506 2222-1650) and then take the Liberia-Curubandé or Liberia-Colonia Blanca buses, both of which stop at the entrance of the Santa María Sector.

By plane: You can also catch a flight between Juan Santamaría airport and Liberia international airport, with daily departures on Sansa or Aerobell Airlines. From there, you can rent a car and drive to the park.

#### **ENTRY FEES**

Costa Rican citizens and residents	¢1.000
Foreign adult	\$15
Children (Costa Rican citizens and residents aged 2-12)	¢500
Children (non-residents aged 2-12)	\$5
Students	c500
Elementary and high school groups: organized and coordinated with the	

Écotourism Program ecoturismo@acguanacaste.ac.cr

rates do not include VAT



The Pailas ranger station offers visitors the opportunity to spend the night in adjacent camps, located 200 meters from the information booth within a forest area, with a capacity for 40 people.

The station is the main base of operations of the Restoration and Silviculture Program of the Guanacaste Conservation Area. One of the program's main activities is gathering information on the restoration of degraded environments and the implementation of activities that accelerate the natural restoration of those environments within the ACG, in sites that have been heavily disturbed by human activity.

A partial inventory of biodiversity in the Refuge reports 118 species of trees and shrubs, more than 150 species of fungi and 135 species of birds (27% of which are migratory).

The Horizontes Experimental Forestry Station is located in the district of Nacascolo, canton of Liberia in the Province of Guanacaste, Costa Rica.



Dry Tropical Forest

the 60 and 184 m

70% coverage

Previously, the Station's land was a ranch on which cattle ranching and agriculture took place, with extensive crops such as rice, sorghum and cotton.

anual

The station is intended to be the most important forestry center in the dry region of Guanacaste and has basic lodging facilities, a dining room and an auditorium for holding events, with special emphasis on training and research.



To visit this site you must make a reservation at the following address reservaciones.acquanacaste.ac.cr. More information: 8997-3341.



#### Sites you can visit



Bajo Sombra Trail El Saltillo Ruta Corta Trail (temporarily closed) El Saltillo Ruta Larga Trail Arboretrum La Laguna Trail El Saltillo Waterfall

Other activities you can do at the station:



Horse riding



Night walks



Mountain bike (Temporarily closed)



### **Protected Areas**

#### How do you get to Horizontes Forest **Experimental Stations?**

**By bus:** Take a bus on the Liberia-El Triunfo route, which takes about 50 minutes. You must

get off at the first intersection, before reaching the town. From there, you will leave the paved road, and walk approximately 3km. Check the schedules at (506) 2666-0517.

**By vehicle:** We are located 38 km from the city of Liberia. From Liberia, head west on the

Nicoya highway (Route 21) for 18 km, to the community of Guardia. After the bridge over the Tempisque River, turn north, just where the Dolt Center mall is located (Route 253). Then continue for 11 km to the turnoff for Playa Cabuyal. Take the road that goes to Playa Cabuyal and El Triunfo for 3.5 km until your reach the crossroads at the entrance to the Station where you'll need to continue for 3 km along a gravel road to the lodge and the administrative area of the Station.



**ENTRY FEES** 

Costa Rican citizens and residents	¢1000
Foreign adult	\$10
Children (Costa Rican citizens and residents aged 2-12)	¢500
Children (non-residents aged 2-12)	\$10
Students	¢1000
Children under 6 years of age, older adults and people with disabilities	Free

Primary and secondary in groups organized and coordinated by the Restoration and Forestry Program: reservaciones.horizontes@acguanacaste.ac.cr

#### Rates do not include VAT

Links

www.acguanacaste.ac.cr/biodesarrollo www.acguanacaste.ac.cr/programa-de-restauracion areasyparques.com/areasprotegidas



#### The site is surrounded by a great biological richness with seven different coastal ecosystems.

The rocky zone is located at the ends of sandy beaches. This ecosystem is characterized by tidal changes and an exposed rocky substrate where algae grow. It offers habitat and food to the diverse community of organisms that inhabit the surface of the rocks, tide pools and crevices. The rocky zone is ideal for observing invertebrates such as those belonging to the orders Porifera (sea sponges) and Actiniaria (anemones); echinoderms such as sea cucumbers, sea urchins and brittle starfish; mollusks like sea slugs, sea cockroaches, snails and oysters; and crustaceans such as crabs, hermit crabs, barnacles and rock lice, all of which exhibit a very interesting variety of adaptations to survive.

#### **Attractives**



Playa Junguillal: A white sand beach that is 2 km in length; its bay-like shape makes it ideal for swimming. In particular, the estuary area is ideal for swimming. Fishing is prohibited, though a variety of activities are available that will allow you to observe the area's diverse marine life with its many species of fish.



Isla Muñecos: This rocky formation is located in Bahía de Junquillal, a bay that is home to a major coral population that can only be observed up close on a rented boat booked in advance. You can find boats for rent in Cuajiniquil.

#### **Trails:**



Sendero El Carao: This circuit trail is suitable for all visitors. Its main attraction is the dry forest, though mangroves and a beach landscape are also present. At 600 m in length, it takes around 15 minutes to complete. The trail is just 30 meters above sea level and is a great place to spot birds and mammals, though its main focus is touring the forest regeneration area. Among the most common birds that can be observed are parakeets, magpies and crab hawks. Trees such as cenízaro, guanacaste, carao, papaturro and cornizuelo are common.

### **Protected Areas**



### Bahía Junquillal NWR





Sendero el Estero Seco: It is a straight-line trail suitable for all visitors, with attractions including the estuary and beach landscape. The trail is a great place to spot birds and mammals. The trail, which is completely at sea level, has a length of 800 m and takes 20 minutes to hike. The access point is near the day area. It is easy to spot organisms of the coastal area along the trail, including crabs, raccoons, hawks and fish.



Sendero La Laguna: It is a gently curving trail suitable for all visitors, with attractions including the lake and beach landscape. You may also encounter birds and mammals along the trail. It's 800 m in length and located at sea level, taking around 20 minutes to complete. The trailhead is right at the end of the camping area. During the rainy season, many organisms of the coastal zone can be seen in the area, and migratory birds can easily be observed in the lake.



Bahia Junguillal Natural Wildlife . Located within the city of La Cruz in Guanacaste, Costa Rica, the refuge is about 33 kilometers from Liberia and borders the Santa Rosa National Park. It was created with the aim of preserving and conserving a regeneration zone, as well as a dry forest that extends to the edge of the beach and coastal mangrove. It also offers opportunities for tourists to take in the coastal environment.



The most common birds include the orange-fronted parakeet (Aratinga canicularis), yellow-naped parrot (Amazona auropalliata), white-throated magpie-jay (Calocitta formosa), and several species of hawks. During the rainy season it is possible to observe the roseate spoonbill (Ajaia ajaja). On the coast, noteworthy species include pelicans (Pelecanus occidentalis) and the magnificent frigatebird (Fregata magnificens).



#### • Location:

The park is located 46 km north of the city of Liberia. Take the Carretera Interamericana to the control post at the entrance to Cuajiniquil. From there, keep going for 8 km until you reach the community of Cuajiniquil, then head north for 4 km on a dirt road and you will reach the main entrance of the refuge.

<b>S</b> ENTRY FEES	
	Rates do not include VA
Costa Rican citizens and residents	¢2000
Foreign adult	\$15
Children (Costa Rican citizens and residents aged 2-12)	¢500
Children (non-residents aged 2-12)	\$5
Rates for campers per person per day (national)	¢4000
Rates for campers per person per day (foreign)	\$19

#### More information:

- 🖉 Bahía Junquillal Wildlife Refuge 2200-9484
- Regional ACG: 2666-7718 / 2695-0441

www.acguanacaste.ac.cr/turismo/sector-junquillal

Hours: every day from 7:00 am to 5:30 pm, varying during the high season, when the park is staffed from 7:00 am to 7:00 pm.



### Isla Bolaños

sla Bolaños was created on February 13, 1981 in order to conserve seabirds and protect one of the few known sites in Costa Rica for the nesting colonies of magnificent frigatebirds (Fregata magnificens), as well as the nesting sites of brown pelicans (Pelecanus occidentalis), and the American oystercatcher (Haematopus palliatus). The refuge is part of Santa Rosa National Park and is located in Salinas Bay, near the border of Nicaragua and Costa Rica.

The island is a rocky mountain 80 meters high, with an area of about 25 ha. It is situated 15 minutes from Puerto Soley, in the northwestern part of the Costa Rica, forming part of the protected block of the Guanacaste Conservation Area.

The oval-shaped island's rugged terrain is composed of numerous layers of sedimentary rocks that are approximately 40 million years old. The geological features left behind in the rocks by the passage of time are extremely attractive and have great scientific importance as evidence of storms and meteorological phenomena that have affected the site. Plant and animal fossils tell how the storms came suddenly and many could not escape.

The island has bright white sand beaches on the eastern end, with shell and clam mounds. In the rocky areas, several species of crabs can be found,

### **Protected Areas**

most notably giant land crabs. In addition, the waters surrounding the island are a beautiful clear blue, which make it easy to spot the abundant marine life.



**[**]

#### Things to remember

- At Isla Bolaños, there are no facilities on the island.
- Only guided tours with authorized guides.
- Seabirds can be observed from a boat (fishing boats can be rented in Puerto Soley).
- Coordination for visits should be made with the ACG at ecoturismo@acguanacaste.ac.cr and 2666-5051.
- The island has no marked trails, though hiking is possible during the low tide. A single trail is currently being planned, which will facilitate visits to the birdwatching point.



### Isla Bolaños Wildlife Refuge

Return to map

#### How do you get to the Isla Bolaños Wildlife Refuge?

#### Since it is an island, situated about 3 km from Puerto Soley, the refuge can only be accessed by sea.

From San Jose, Puerto Soley can be accessed by vehicle or private/ public transportation. Visitors arriving from Liberia International Airport can also easily reach the national refuge. Once in Puerto Soley, the best way to reach the refuge is with a guided boat ride, which will help avoid disturbing the wildlife. Transportation can be arranged in Puerto Soley, by means of a 3 km (1.9 miles) trip to the island. The trip from San José to Liberia takes about 6 hours by private vehicle.

#### By car

From San José: Drive west towards Puntarenas and then take the Interamericana highway until you reach the canton of La Cruz.

From Daniel Oduber International Airport, Liberia (LIR): Keep going on the road towards Liberia and then take the Interamericana highway until you reach the canton of La Cruz. The refuge is located in Bahia Salinas, near the Nicaraguan border, 6 km southwest of the town of La Cruz.



### You can take the San José - La Cruz - Peñas Blancas bus, the

final destination of which is the border crossing with Nicaragua. The bus takes about 5 hours from San José (Transportes Deldú, +506 2256-9072).

You can also take a bus from San José to Liberia, which takes about 4 hours (Pulmitan Liberia, +506 2222-1650) and then take a bus from Liberia to La Cruz (Arrieta Terminal). From there, Puerto Soley is 6 km away, and can be reached by vehicle or walking. In Puerto Soley, it is possible to arrange boat transportation to Isla Bolaños at any time of the year.



You can also catch a flight between Juan Santamaría airport and Liberia international airport, with daily departures on Sansa or Aerobell Airlines. From there, you can rent a car and drive to Port Soley, which can take approximately 1.5 hours.



The Iguanita National Wildlife Refuge is located in the Nacascolo Peninsula, and is part of the Papagayo Tourism Pole. Playa Iquanita offers placid, calm waters that are ideal for a little swimming, since Culebra Bay is protected from the open waters of the Pacific Ocean. Its territory includes 35.8 ha of a restricted area (31% of the total area) in a strip of forested land surrounding the mangrove swamp.

The Iguanita National Wildlife Refuge is part of the Guanacaste Conservation Area in northwestern Costa Rica, with warm average temperatures that range from 22°C (70°F) to 34°C (90°F), and the area includes primary forest, tropical dry forest, mangrove forest and a marine portion in the bay.

The region contains a large number of tourist, educational and scientific attractions, which are accessible to the public thanks to the proximity of the refuge to the community of Liberia. These attractions play an important role in the sustainable management of natural and cultural resources, ensuring that the refuge can be protected while maintaining the community's traditional use of the beach.

Some 67 marine species have been recorded in the In addition, the Iguanita National Wildlife Refuge is Iguanita National Wildlife Refuge, including some interested in protecting, preserving and using its preof commercial interest such as snapper, lobster and Hispanic cultural resources in its natural environment. cambute, 110 species of birds such as the common These cultural resources were fundamental black hawk (Buteogallus anthracinus), the orangecomponents in the social, economic and religious fronted parakeet (Aratinga canicularis) and the network that linked over 65 pre-Hispanic villages clay-colored thrush (Turdus grayi), 27% of which and towns around Culebra Bay with those of the are migratory, as well as 10 species of terrestrial Tempisque Valley and the Cordillera de Guanacaste, mammals such as howler monkeys (Alouatta palliata) and which must be protected and conserved in and white-tailed deer (Odocoileus virginianus), and accordance with the National Archeological Heritage the black spiny-tailed iguana (Ctenosaura similis), Law. as well as other iguana species and a wide variety of snakes, including threatened and endangered The refuge is located within the Gulf of Papagayo species. The presence of these species underscores Tourist Pole, an area of great beauty and with the recommendations for increased protection diverse natural and cultural resources. The result is efforts in the area in the long term. In terms of a greater social interest and concern for conserving the flora, some 118 species of trees and shrubs the environment while also ensuring permanent have been recorded, including the jobo (Spondias access and the right of all Costa Ricans to enjoy Playa mombin), indio desnudo (Bursera simaruba), ronrón Iguanita, especially the inhabitants of Guanacaste, (Astronium fraxinifolium) and the tea mangrove since most people from the region are unable to (Pelliciera rhizophorae). afford a stay in the major tourist developments.









The Iguanita National Wildlife Refuge does not have any amenities for the public. Other nearby parks include the Costa Esmeralda National Wildlife Refuge, Las Baulas National Marine Park and Santa Rosa National Park.

### Iguanita Wildlife Refuge

How do you get to the Iguanita Wildlife Refuge?

By car. Please note that the road conditions for the final 7 km are quite challenging, so a 4×4 vehicle is essential to reach the refuge.

From San José: Drive north towards Puntarenas and then follow the Interamericana Highway until you reach Liberia. Turn left, continue for about 8 km (5 miles), turn right at the Do It Center towards the Four Seasons Hotel and continue along the road for about 6 km (3.7 miles), then turn left on an unpaved road towards the Iguanita Wildlife Refuge and continue for another 7.5 km (4.5 miles) until you reach the entrance to the Iguanita Wildlife Refuge. This route requires a total of 5 to 6 hours from San José.

#### From Daniel Oduber International Airport, Liberia (LIR):

Drive south towards Santa Cruz, continue for about 8 km (5 miles), turn right at the Do It Center towards the Four Seasons Hotel and continue along the road for about 6 km (3.7 miles), then turn left on an unpaved road towards the Iguanita Wildlife Refuge and continue for another 7.5 km (4.5 miles) until you reach the entrance to the Iguanita Wildlife Refuge.

By bus: There are no buses to the Iguanita Wildlife Refuge. However, you can take a bus on the San Jose - Liberia route (Pulmitan, +506 2222-1650) which takes about 5 hours, and from there you can take a cab or rent a car and drive to the Iquanita Wildlife Refuge, which takes about 40 minutes. It is recommended to purchase your ticket one day in advance to secure your space.

There are also several private transportation services (shuttle buses) that can take you from San José or Liberia to Papagayo.

By plane: Take a flight between Juan Santamaría airport and Daniel Oduber Quirós Airport in Liberia, with daily departures on Sansa or Aerobell Airlines. From there you can take a cab or drive to Iquanita Wildlife Refuge, which takes approximately 40 minutes.

#### More information **Tempisque Conservation Area**

- 🖂 acg@acguanacaste.ac.cr
- (606) 2666-0630 / (506) 2666-7718
- <u>costaricainfolink.com</u>
- Bahía Culebra, Nacascolo, Liberia, Guanacaste, Costa Rica

Other nearby parks:

- Costa Esmeralda National Wildlife Refuge
- Las Baulas Marine National Park

Natural spectacles Guanacaste

Santa Rosa National Park

<u>Return to map</u>



#### Whale watching

Whale watching activities along the northern Pacific coast focus on humpback whales (Megaptera novaeangliae). The coastal communities in the country's southern Pacific region have a longer history of whale watching activities (Dominical, Uvita, Drake Bay, Caño Island, Golfo Dulce). However, in recent years, commercial whale watching has also come to coastal communities in the northern Pacific (Cuajiniquil, Gulf of Papagayo, Tamarindo, El Coco, Sámara, etc.). During the winter in the northern hemisphere (December to March), the humpback whales that feed off the northwestern coast of the United States (Washington, Oregon and northern California) migrate to the tropical waters of Costa Rica to mate, give birth and nurse their calves.

These giant, majestic mammals and their young can be seen between December and April in northern Costa Rica and further south from the first weeks of July until the end of October.

Whale watching has provided important benefits for environmental education and research, as well as providing the perfect excuse to see some of the most beautiful and impressive natural sites in Costa Rica.



90

### Natural spectacles Guanacaste



**Olive ridley turtle** (Lepidochelys olivacea)

Playa Nancite is located in the marine zone of the ACG, in the northeastern part of the Gulf of Papagayo. At the moment it is only open for research, tourist visits are not allowed. This remote beach is home to an olive ridley turtle population that has been studied intermittently since its discovery as an arribada beach in 1970. An arribada is the massive and synchronized nesting of thousands of turtles of this species, which occurs in the span of a few nights.

Today there are four known major nesting beaches, Escobilla in Mexico, Gahirmatha and Rushikulya in India and Ostional in Costa Rica. There are also smaller arribada beaches, La Flor and Chacocente in Nicaragua, La Marinera and Isla Cañas in Panama, and Nancite in Costa Rica. At Nancite beach, arribadas occur approximately once a month and mainly during the months of August to November, although arribadas have been observed to occur in every month of the year.

The population has collapsed, but has since stabilized and now shows signs of recovery.

www.acguanacaste.ac.cr





### Natural Spectacles







#### "Flying" under the waters

Devil rays are cartilaginous fish (like sharks) that belong to the Mobulidae family, which also includes giant manta rays (Manta birostris). The most noteworthy characteristic of this family is the presence of modified cephalic fins in the form of "horns". Devil rays can reach an astounding width of 5 meters, second only to manta rays in size. They live in highly fragmented populations that are widely distributed in the tropical and temperate waters of the world.



Manta and devil rays (genus Mobula) are pelagic rays. This means that, unlike most other ray species, they are always swimming in the water column rather than resting on the seafloor.

Their presence is seasonal in the bays of northern Guanacaste, especially in Santa Elena Bay and the Gulf of Papagayo. It is possible that this is related to their feeding and the presence of productive waters (where plankton is abundant) due to the winds and the influence of the Costa Rican Dome. This natural phenomenon occurs in the northern Pacific off of Costa Rica, during the dry season (December to April).

#### Manta rays are acrobats too

These winged fish are capable of throwing themselves more than two meters out of the water and can sometimes hover in the air for several seconds before splashing back down. They are a major draw for diving and ecotourism worldwide since, in addition to being harmless, the large ones are usually docile and curious.

Some biologists believe that they do this to get rid of the remoras that tend to stick to their backs.

Another hypothesis is that the sound derived from hitting the water as they fall serves as a means of

communication. They are also believed to do so for play and even as part of courtship.

#### Endangered

Unfortunately, manta rays and devil rays are increasingly threatened worldwide due to a recent surge in the demand for their gills. This organ, which is used for breathing, is falsely sold as part of Chinese "traditional medicine" to cure all kinds of ailments.

Devil rays are believed to be among the least fertile of all marine fish species. Their high vulnerability to overexploitation is due to their biological characteristics, which include late maturity (they take up to 10 years to reach sexual maturity), a long gestation period (up to about one year), an exceptionally low number of offspring (only one calf every two to three years) and significant longevity (with an estimated life expectancy of 40 years for reef manta rays).

Because they are difficult to study, very little is known about their biology and ecology, which makes it difficult to develop management and conservation programs for their populations.

#### Costa Rican thermal dome

The high concentrations of nutrients, phytoplankton and other organisms essential to the food chain in the Dome make it an important carbon sink and

### Natural Spectacles








an area of exceptional importance for multiple species.

Likewise, connectivity between the habitats of the high seas and the coastal areas of Central America is of significant importance for migratory species such as sharks, whales, rays, billfishes, sea turtles, and others, including species of importance for commercial fishing such as tuna, mahi mahi and squid.









### Services Liberia

Service	Contact
Guanacaste Tourism Chamber CATURGUA	Tel.: 2668-1160 Nearby Daniel Oduber Quirós International Airport
Municipality of Liberia	Tel.: 2666-0169 info@muniliberia.go.cr
ICT reginal offices in Liberia Airport	Tel.: 2666-2976 walter.torres@ict.go.cr
Inmigration Policy	Tel.: 2299-8100
CIMA LIBERIA Hospital	Tel.: 2690-8500
Clínica San Rafael Arcángel	Tel.: 2690-5500
Dr. Enrique Baltodano Briceño Hospital	Tel.: 2679116
Firefighters	Tel.:2666-0279 Y 911
Red Cross	Tel.: 2666-7666
Banking services	There are 5 banks en Liberia y ATM's
Gas Stations	3 central canton in Liberia and 3 in sector Comunidad
Pharmacies	8 pharmacies
Shopping Centers and Supermarkets	6 supermarkets 2 shopping centers

COSTA RICA COUNTRY CODE: 506

(If you are calling from another country)

# Directory of Services

### **Directory of Services**

### Services La Cruz

Service	Contact
Chamber of Development of Commerce and Tourism of La Cruz (ASCATUR)	Tel.: 8882-0531 / 8838-9639 8381-4030
CETUR	8382-3020
Municipality of La Cruz	Tel.: 2690-5700 info@munilacruz.go.cr
ICT reginal offices in Liberia Airport	Tel.: 2666-2976 walter.torres@ict.go.cr
Guanacaste National Police School Murciélago Guanacaste	Tel.: 2679-1151
Inmigration Policy	Tel.: 2299-8100
Hospital Metropolitano	Tel.: 4000-3822
Clínica Salud CCSS - La Cruz	Tel.: 2679-1116
Dr. Enrique Baltodano Briceño Hospital - Liberia	Tel.: 2679-1116
Red Cross	Tel.: 2679-9146
Firefighters	Tel.: 2547-3700 y 911
Banking services	There are 3 banks in La Cruz and ATMs
Gas Stations	24 hours on the road to the Peñas Blancas border
Pharmacies	3 pharmacies
Shopping Centers and Supermarkets	2 supermarkets

### Directory of Services

### Return to map

### Services Carrillo

Service	Contact
Guanacaste Chamber of Tourism CATURGUA	Tel.: 2668-1160 Nearby Daniel Oduber Quirós International Airport
Municipality of Carrillo	Tel.: 2688-8039 info@municarrillo.go.cr d_pina@municarrillo.go.cr
ICT reginal offices in Liberia Airport	Tel.: 2666-2976 walter.torres@ict.go.cr
Inmigration Policy	Tel.: 2299-8100
CIMA LIBERIA Hospital	Tel.: 2690-8500
Clínica San Rafael Arcángel	Tel.: 2690-5500
Dr. Enrique Baltodano Briceño Hospital	Tel.: 2679116
Firefighters	Tel.:2666-0279 Y 911
Red Cross	Tel.: 2688-8733 Y 911
Banking services	There are 3 banks in Carrillo and ATM's
Gas Stations	3 gas stations 1 in Belén de Carrillo and 1 in Filadelfia
Pharmacies	6 pharmacies
Shopping Centers and Supermarkets	4 supermarkets 2 shopping centers

### Services Cañas

Servicio	Contacto
Guanacaste Chamber of Tourism CATURGUA	Tel.: 2668-1160 Nearby Daniel Oduber Quirós International Airport
Municipality of Cañas	Tel.: 2690-4000
ICT reginal offices in Liberia Airport	Tel.: 2666-2976 walter.torres@ict.go.cr
Inmigration Policy	Tel.: 2299-8100 Location: Liberia
CIMA LIBERIA Hospital	Tel.: 2690-8500
Cañas Chamber of Tourism and Industry	Facebook Cámara Comercio Industria y Turismo Cañas
Dr. Enrique Baltodano Briceño Hospital	Tel.: 2679116
Firefighters	Tel.:2547-3700 y 911
Red Cross	Tel.: 2669-3396
Banking services	There are 3 banks in Cañas
Gas Stations	2 gas stations: Mogote y Bagaces
Pharmacies	4 pharmacies
Shopping Centers and Supermarkets	3 supermarkets 1 shopping centers

### Servicios Bagaces

Service	Contact
Guanacaste Chamber of Tourism CATURGUA	Tel.: 2668-1160 Nearby Daniel Oduber Quirós International Airport
Municipality of Bagaces	Tel.: 2690-1300 iinfo@bagaces.go.cr
ICT reginal offices in Liberia Airport	Tel.: 2666-2976 walter.torres@ict.go.cr
Inmigration Policy	Tel.: 2299-8100
CIMA LIBERIA Hospital	Tel.: 2690-8500
Dr. Enrique Baltodano Briceño Hospital	Tel.: 2679116
Firefighters	Tel.:2547-3700 y 911
Red Cross	Tel.: 2673-0753
Banking services	There are 2 banks in Bagaces and ATM's
Gas Stations	2 gasolineras: Mogote y Bagaces
Pharmacies	4 farmacias
Shopping Centers and Supermarkets	3 supermercados 1 centros comerciales



#### INMIGRATION

Center of attention to the citizen, Call Center: 1311 Office Hours: Monday to Friday from 7:00 a.m. to 5:00 p.m. to 6:00 p.m. Saturdays from 9:00 a.m. to 2:00 p.m. Sundays does not attend www.migracion.go.cr

#### PEÑAS BLANCAS REGIONAL OFFICE

La Cruz Guanacaste Tels: 2299-8006 / 2677-0053 / 2677-0064 / 2677-0230

### **Directory of Services**

# Road information and airports

Place	Contact
Tobías Bolaños Airport, Pavas. Son José	Tel.: 2232-28201/2232-7330
Juan Santamaría International Airport: Flight Information	Tel.: 2437-2626
Daniel Oduber Quirós International Airport, Liberia Guanacaste Information	Tel.: 2668-1010
Private Tourist Transportation	
Air Transport	
Air flight Sansa San José- Golfito 50 mir Airport. From Golfito Airport to Golfito city cente There are currently two airlines that prov	
SANSA	Tel.: 2290-4100/2290-4400 sansareservations@taca.com www.flysansa.com
Aerobell Hangar #2	Tel. 4000-2030 Pavas Aiport www.aerobell.com
Departures from Juan Santamaría	International Airport.
Air taxi Centroamericano AVIONES TAXI AEREO S.A	Tel: (506) 2431-0160/ (506) 2431-0293 reservations@airchartercentralamerica.com Pavas Airport www.tacsa@racsa.co.cr
Paradise Air Pavas Airport	Tel.: 2231-0938, 2296-3600. www.flywithparadise.com
Helicopters	
Aensa	Tel.22321248 www.aerotourscr.com

Î

### Costa Rica is a place where nature abounds and adventure awaits you. Just remember:

- Book tours offered by authorized travel agencies.
- Always check local weather conditions and forecasts before heading out on a tour.
- Make sure that the tour guide provides you with safety instructions and the rules of the activity before starting a tour.
- Make sure that the company has an operating permit issued by the Ministry of Health, insurance policies and certified tour guides.



Name	Web Site	E-mail
Tourist Activities		
PROYECTO ECO-TURÍSTICO CATARATAS LLANOS DEL CORTES	https://www.bagaces.go.cr/	wguido@bagaces.go.cr
THE CONGO TRAIL CANOPY TOURS	https://www.congocanopy.com/en	canopytour@racsa.co.cr; congotrail@racsa.co.cr
EL VIEJO WETLANDS	https://www.elviejowetlands.com/	avargas@elviejowetlands.com
HACIENDA EL ROBLE AND ADVENTURE CENTER	http://ziplineelroble.com/about/	crisarrieta0266@gmail.com; haciendaelrobleadventure@gmail.com
VANDARA HOT SPRINGS AND ADVENTURE	https://vandara.travel/es/	komrales@skyrek.com
CIUDAD BLANCA GASTRO PARK	https://www.facebook.com/Ciudad-Blanca-Gastro-Park	ciudadblancagastropark@gmail.com
RIO PERDIDO & THERMAL RIVER	https://www.rioperdido.com/es	admin@costaplan.com; notificaciones@ghp.cr
HACIENDA EL CENÍZARO TOURS & ADVENTURES	http://www.haciendaelcenizaro.com/	reservaciones@haciendaelcenizaro.com; adrian@haciendaelcenizaro.com
DIAMANTE ECO ADVENTURE PARK	https://diamanteecoadventurepark.com/	info@diamanteadventure.com
PONDEROSA ADVENTURE PARK LIMITADA	https://ponderosaadventurepark.com/	saludocupacional@ciudadponderosa.com; rsoto@ciudadponderosa.com
CUAJINIQUILTOURS	https://www.facebook.com/CuajiniquilTours	olgerlara24@gmail.com
Aquatic recreational activities		
ACTIVIDAD RECREATIVA ACUÁTICA SAFARI COSTA RICA Y AQUALORD	https://www.facebook.com/AquaLordTours/	aqualordcr@gmail.com
GOSOUTH ADVENTURE	https://www.gosouthcr.com/	info@gosouthcr.com; rebeca.rojas@gosouthcr.com
SCUBA CARIBE	https://www.scubacaribe.com/	alberto.leonard@tcm-int-com
EL REFUGIO NACAZCOL ECOTOURS	http://www.elrefugioguanacaste.com/	elrefugiotours@gmail.com; josearaya44@gmail.com
JET SKI JIREH	https://www.facebook.com/jetskijireh/	jetskiesquivel@gmail.com
BLUE DREAM ADVENTURE	https://bluedreamsadventure.com/	info@bluedreamsadventure.com; siriosdelcoco@gmail.com
CATAMARÁN OCEAN TOURS	https://www.facebook.com/Vision-Catamaran	info@catamaranoceantours.com
ACTIVIDAD RECREATIVA ACUÁTICA NORTH PACIFIC ADVENTURES	https://www.northpacificadventure.com/ www.facebook.com/northpacificadventure/	$info@northpacificadventure.com\ ;\ ylara@northpacificadventure.com\ ;\ ylara@northpacificadventure.c$
Travel agency		
ADVENTURE AIR HELICOPTERS	https://flyadventureair.com/	sales@flyadventureair.com
AGENCIA DE VIAJES SAN RAFAEL TOURS AND TRANSFER	https://pacifictourscostarica.com/	trans.ama@hotmail.com
AGENCIA DE VIAJES RECEPTIVA COSTA RICA DMC TOURS	https://costaricadmc.com/es/	info@costaricadmc.com
AGENCIA DE VIAJES WITCH'S ROCK CANOPY TOURS	https://witchsrockcanopy.com/	witchrockcanopytour@hotmail.com
AGENCIA DE VIAJES RECEPTIVA SENDEROS LOS TRES MONOS	https://3monkiescr.com/	reservations@3monkiescr.com; sostenibilidad@3monkiescr.com
TICO TOURS	https://www.ticotoursguanacaste.com/	mberny10@yahoo.com; reservations@ticotoursguanacaste.com; porrasyvasquez@gm manager@ticotoursguanacaste.com
AGENCIA DE VIAJES AVISPAS ADVENTURES	http://avispasadventures.com/	info@avispasadventures.com
AGENCIA DE VIAJES CATOURS	https://centralamericantours.net/	info@catours.net
AGENCIA DE VIAJES EMISORA MARDIGI TOURS	https://mardigitours.com/	mardigitranscr@yahoo.com; info@mardigitours.com
AGENCIA DE VIAJES COSTA RICA UNIQUE TRANSFERS & TOURS	https://crunique.com/	info@crunique.com
AGENCIA DE VIAJES RECEPTIVA PLUS PAPAGAYO TOURS AND TRANSFERS	https://www.facebook.com/pluspapagayo/	info@pluspapagayo.com
GUANACASTE TOURS & TRANSFERS	https://www.guanacastetoursandtransfers.com/	go@guanacastetoursandtransfers.com
AGENCIA DE VIAJES EMISORA NEXUS TOURS	https://www.nexustours.com/	mborgues@nexustours.com
AGENCIA DE VIAJES RECEPTIVA TENORIO ADVENTURES	https://www.tenorioadventurecompany.com/	tenorioadventures@gmail.com

	Telephone
	26901342
	26664422
	22004622, 22960966
	26750196, 85058666, 88274706
	24794174
	40002333
	86305050
	21055200
	21057171
	26791019
	83765206
	88456404
	26971549
	26970490
	87122159
	26700695
	83356132
	84079798
	26674040
	88295084
	47029412
	26967101
	26680076, 26680074
nail.com;	26721248, 88331410
	26671180
	26680148
	88769308, 88869136
	26701207
	26670422
	89152729
	26667887
	26688203



Name	Web Site	E-mail
AGENCIA DE VIAJES RECEPTIVA OLYMPUS TOURS COSTA RICA	https://www.olympus-tours.com/tours/guanacaste/	esanchez@olympus-tours.com
AGENCIA DE VIAJES RECEPTIVA ORIGEN EXTRAORDINARY ESCAPES	http://www.origenescapes.com/	sisinio@origenescapes.com
AGENCIA DE VIAJES RECEPTIVA TROPICAL COMFORT TOURS S.A.	https://i27600.wixsite.com/tropicalcomfortcr	leslieviajero@yahoo.com; nellyquiros@gmail.com; managment@tropicalcomfor-c
BLUE MARLIN	https://www.sportfishingbluemarlin.com/	bluemarl.delgado@gmail.com
AGENCIA DE VIAJES DELUXE TRAVAL AGENCY	http://www.falcontourscr.com/	deluxetravelcostarica@gmail.com
AGENCIA DE VIAJES NATURAL DISCOVERY COSTA RICA	https://www.facebook.com/naturaldiscoverycr/	info@naturaldiscoverycostarica.com
AGENCIA DE VIAJES TRANS MIRATOURS	https://transmiratours.com/es/	info@transmiratours.com
AGENCIA DE VIAJES AMSTAR DGT COSTA RICA	https://www.amstardmc.com/destinations/costa-rica/guanacaste/	smolina@amstardmc.com; jbarrant@amstardmc.com; lcoto@pscattorneys.com
OUTDOOR EXPLORER CR	https://outdoorexplorercostarica.com/	raraya@outdoorsexplorerscr.com
Night Centers		
WEEKEND BAR AND LOUNGE	https://www.facebook.com/barweeknd/	sakuraoro11@hotmail.com
CENTRO NOCTURNO ZI LOUNGE	http://www.zilounge.com/	fabb506@yahoo.com
BAR LIB	https://www.facebook.com/LIBCRC/	musilib@gmail.com
DISCOTECA SUPREMACY	https://www.facebook.com/pg/supremacyclub/videos/	
Restaurants		
MANTI RESTAURANT	https://www.facebook.com/MantiRestaurante/	berniarias1985@gmail.com; ronald.guerrero@hotmail.com
RESTAURANTE PALAVICINI	https://www.facebook.com/Restaurantes-Palavicini-1249681628375850/	
RESTAURANTE OZAKI	https://www.facebook.com/OZAKILIBERIA/	fabianat.1006@gmail.com
RESTAURANTE IGUANA RELAX	https://www.facebook.com/IguanaRelax/	mauricioartavia_2009@yahoo.com
RESTAURANTE EL CALLEJERO	https://www.facebook.com/ElCallejeroCR/	elcallejerofoodtruck@gmail.com
RESTAURANTE LA PARRILLITA DE JUALIAN-JO	https://www.facebook.com/parrillitadeJulianJo	grismayo16@hotmail.com
RESTAURANTE ZONA DE AMIGOS	https://www.facebook.com/Restaurante-zona-de-amigos-1159758590829664/	ivanmedina0910@gmail.com
RESTAURANTE Y MARISQUERÍA SABOR PORTEÑO	https://www.facebook.com/Sabor-Porte%C3%B1o-Restaurante-152251761459691/	freddyespinozag@yahoo.com
RESTAURANTE ITALIANO CASA VIEJA	https://www.tripadvisor.es/	bostonbig@live.it
RESTAURANTE Y MARISQUERÍA TONY	https://www.facebook.com/pages/Restaurante	zhangt208@gmail.com
XIN LONG	http://directmap.ws/guanacaste/1325	gestionesgiselalfaro@gmail.com
RESTAURANTE LA TORTILLERÍA	https://cr.polomap.com/guanacaste/6610	centroturisticoelguaco@gmail.com
RESTAURANTE EL JAGUAR	https://www.buenavistadelrincon.com/es/restaurantes-bares/	sostenible@buenavistalodgecr.com
RESTAURANTE BEACH CLUB BAR AND GRILL	https://www.facebook.com/Con-Gusto-Bistro-367270823353613/	congustobistro@yahoo.com; arojas@desarrollosrocamar.com
REST PACIFICO BEACH CLUB	https://www.pacifico-costarica.com/beach-club/	
REST FATHER ROOSTER	http://www.fatherrooster.com/index.php	
RINCON COROBICÍ	http://www.raftingguanacaste.com/restaurant.html	
RESTAURANTE GUANA'S	https://www.facebook.com/guanascr/	guanas@grupocorcovado.com
RESTAURANTE DONDE PIPE	https://www.dondepipe.com/	fgazel@racsa.co.cr
POSADA REAL CAFÉ	https://cafeteandocr.com/posada-real-cafe/	info@posadarealcafe.com
ASÍ ES MI TIERRA	https://www.facebook.com/Restaurante-Peruano	
RESTAURANTE SUSHI TO GO	https://www.facebook.com/sushihouseliberia/	sushitogoliberia@gmail.com

	Telephone
	61406855
	47021504
r.com	88120355, 83507000, 26652189
	83829090
	83738963
	26678707
n	
	83808840
	26701978
	26650741
	86790942
	26651505
	26658951
	26654111
	26653435
	60406401
	26656851
	61055026
	26652168, 26652128
	26678314
	26901400, 88415330, 26901414
	47018201
	26702217
	26701246
	26690303
	26653022
	26654343, 88541991
	26650219
	26611012
	26660674



Name	Web Site	E-mail
FOODNICATION CAFÉ	https://www.facebook.com/Foodnication.cr/	info@foodnication.com
RESTAURANTE LIBERIA SOCIAL CLUB	https://liberia-social.business.site/	liberiasocial@gmail.com
RESTAURANTE HONOLULÚ	https://www.facebook.com/liberiahonolulu/	katheringmedinaz1@gmail.com
RESTAURANTE PIZZA PRONTO	https://www.facebook.com/Pizzer%C3%ADa-Pronto-1645672968807906/	pizzapronto@hotmail.com
ATELIER SENSORIAL FOOD	https://www.facebook.com/Atelier-Sensorial-Food-111970530545242/	ateliersensorialfood@gmail.com
RESTAURANTE EL COMEDOR CARIBEÑO	https://m.facebook.com/El-Comedor-Caribe%C3%B1o-103861367892865/	
Lodging		
HOTEL Y VILLAS NACAZCOL	https://www.nacazcol.com/	operaciones@a-v.cr
HOTEL EL BRAMADERO	http://www.hotelbramadero.com/	info@hotelbramadero.com
HOTELAMAREA		rrhh@ocotalresort.com; reservations@ocotalresort.com; generalmanager@ocotalresort.com
HOTEL LAS ESPUELAS	http://las-espuelas-bar-restaurant.hotelsguanacaste.com/es/	info@hotellasespuelas.com
HOTEL CAÑAS	https://www.hoteles.com/ho610761/hotel-canas-canas-costa-rica/?modal=dp	hotelcanas@racsa.co.cr; rporras@hotelcanascr.com; ruthporras@gmail.com
HOTEL CONDOVAC LA COSTA	https://www.condovac.com/	info@condovac.com; gestionambiental@condovac.com
HOTEL Y VILLAS SOL PLAYA HERMOSA	https://www.villassol.com/es	calidad@villlassol.com; gecheverria@villassol.com; recepcion@villassol.com
BAHIA PEZ VELA	https://www.bahiapezvela.com/	reception@bahiapezvela.com; lisa.franklin.bmt@gmail.com; info@bahiapezvela
HOTEL NUEVO BOYEROS	https://hotelboyeros.com/index.php/en/	hboyeros@racsa.co.cr
RANCHO ARMADILLO LODGE	http://www.ranchoarmadillo.com/index.php?home.html	info@ranchoarmadillo.com
HOTEL LIBERIA	https://www.tripadvisor.es	info@hotelliberiacr.com
HOTEL VILLA HUETARES	https://huetarescr.com/	villahuetares@hotmail.com
ALBERGUE COLINAS DEL NORTE	http://www.caribeinsider.com/es/node/47061	hotelcolnorte@hotelcolnorte.com; hotelcolinasdelnorte@yahoo.es; eserraq@gma
CENTRO TURISTICO THERMOMANÍA HOTEL	https://thermomania.net/?lang=es	22730235
HOTEL COCO PALMS	https://www.thepalmscoco.com/index.html	hotelcocopalms@hotmail.com; pattylib@hotmail.com
HOTEL VILLA ACACIA	https://www.villacacia.com/	villaacacia@gmail.com; villacaciahotel@gmail.com
HOTEL OCCIDENTAL GRAND PAPAGAYO	https://www.barcelo.com/es-cr/occidental-papagayo/	papagayo.dir-asist@occidentalhotels.com
HOTEL EL SITIO	https://www.hotelelsitio.com/es/	reservagenerales@guanacasteprivada.com; htlsitio@racsa.co.cr
MONARCH RESORT CONDO HOTEL	https://www.vistabahiaresort.com/es/	egarcia@monarchresortonline.com; reservations@monachresortonline.com; manager@ sortonline.com
ALBERGUE DE PLAYA VILLA BELMAR	http://www.hros.net/hotel/cr/hotelvillabelmarsevillaresort.es.html	info@hotelvillabelmar.com; beltour@racsa.co.cr
ALBERGUE LA PUERTA DEL SOL	https://lapuertadelsolhotel.com/	lapuertadelsolcostarica@hotmail.com; hotelsol@racsa.co.cr
HOTEL LA SIESTA	https://hotel-la-siesta-liberia.vivehotels.com/es/	lasiestaliberia@hotmail.com; ropeflo@hotmail.com; gerencia@hotellasiestacr.c
HOTEL CAÑA BRAVA	http://www.hotelcanabrava.com/	hotelcañas@racsa.co.cr; recepcioncanabravainn@hotmail.com; info@hotelcanabrav
HOTEL RESORT DE MONTAÑA BORINQUEN	https://www.hoteles.com/ho225904/borinquen-mountain-resort-spa-canas-dulces-costa-rica/?- modal=dp	sostenibilidad@hotelborinquen.com; info@borinquenresort.com; dalvarez@hotelborir
PLANET HOLLYWOOD RESORT COSTA RICA	https://www.planethollywoodhotels.com/property/costa-rica	rrhhLIR@royaltonresorts.com; reservationsPCR-LIR@planetholywoodhotel.com
CASA CONDE BEACH FRONT HOTEL	https://www.casacondebeach.com	sporras@porrasyvasquez.com; rlara@csura.com; jporras@grupocasaconde.com
HOTEL LA GUARIA	https://www.facebook.com/HotelLaGuaria/	hlaguaria@hotmail.com
CURUBANDA LODGE (HOTEL DE MONTAÑA ZELANDIA)	http://www.findglocal.com/CR/Liberia/637007242977262/Hotel-Zelandia	reservaciones@curubanda.com
HOTEL MANGROOVE	https://elmangroove.net/es/	jmonge@enjoygroup.net; nellyquiros@gmail.com; asegura@enjoyhotels.ne

	Telephone
	87198646
	26654050
	26662098
	6010 8971
	8664 7575
	26812466, 26812460, 26812401
	26660371, 26663014
com; sales@	26700321, 26701122, 26700324
	26660144
	26690039, 26691294
	26903321, 86443822
ı	26720001, 26720212
.com	26700129, 26670300, 26700624
	26660722, 26660809, 26660995
	26700108
	26660161
	26720052, 22849410, 26720081, 24600963
il.com	26799501, 85031628, 88781295
	22730235
	26700367
	26721000, 26721046
	26909900, 26909905, 26908000, 26908011
	26661211, 26661247
monarchre-	22560711, 26721363, 26721362
	26720276
	26700195, 26700607
com	26660606, 26662950
va.com	26691294
nquen.com	26901900, 26901908
1	
m	26909900, 26909925, 47031000
m	26721001, 85819166
	26660000, 26664444
	26918177, 22691877
t	21057575, 21057576



Name	Web Site	E-mail
CAÑON DE LA VIEJA LODGE	https://www.thecanyonlodge.com/es/inicio/	gerencia@thecanyonlodge.com; reservations@thecanyonlodge.com; info@thecanyonlodg contabilidad@thecanyonlodge.com
HERMOSA HEIGHTS	https://hermosaheightscostarica.com/es/inicio/	hermosaheights@yahoo.com
HOTEL MARCEVA	https://www.facebook.com/Hotel-Marceva-Liberia-110072480595647/	hotelmarceva@yahoo.es
ALBERGUE VILLA BUENA ONDA	http://www.villabuenaonda.com/	reservations@villabuenaonda.com
HOTEL RIU	https://www.riu.com/es/hotel/costa-rica/guanacaste/hotel-riu-guanacaste/	wbracke@riu.com; saludocupacional.gnc@riu.com; reservas@riu.com
HOTEL RIU PALACE	https://www.riu.com/es/hotel/costa-rica/guanacaste/hotel-riu-palace-costa-rica/	roeche@me.com; saludocupacional.xcr@riu.com
HOTEL RINCÓN DEL LLANO	https://www.hotelsone.com/liberia-hotels-cr	hotelrincondelllano@gmail.com
HOTEL PAPAGAYO GOLDEN PALMS RESORT	https://papagayogoldenpalms.com/	reservations@gruppapagayo.com; reservaciones@gruppapagayo.com; gerencia@solpapa sort.com
POSADA DE TURISMO RURAL TIERRA MADRE	http://www.tierramadre.co.cr/	tierramadrecr@gmail.com
HACIENDA Y RESTAURANTE HACIENDA LA PACIFICA	https://www.pacificacr.com/	pacifica@racsa.co.cr; recepcion@pacificacr.com; reservaciones@pacificacr.com
HOTEL KAM TU	https://www.hoteles.com	hotelkamtu@gmail.com
RINCONCITO LODGE	https://rinconcitolodge.com/	info@rinconcitolodge.com; garita055@gmail.com
HACIENDA GUACHIPELÍN	https://www.guachipelin.com/es/	info@guachipelin.com; jbatalla@guachipelin.com; sostenibilidad@guachipelin.cor
HOTEL SECRETS PAPAGAYO	https://www.secretsresorts.com.mx/resorts/costa-rica/papagayo	salud.sepcr@secretsresorts.com; jccalderon@secretsresorts.com
HOTEL COCO BEACH	https://hotelcocobeach.com/	cocobeachhotel@yahoo.com; reservas@cocobeachhotelcr.com
FOUR SEASONS RESORT COSTA RICA	https://www.fourseasons.com/costarica	julio.hernandez@fourseasons.com.; reservations.cos@fourseasons.com; roy.montoya@four com; luis.argote@fourseasons.com; reservations.costarica@fourseasons.com
HOTEL DREAMS LAS MAREAS	https://www.dreamsresorts.com/en_us/resorts/costa-rica/las-mareas.html	sales.dreIm@dreamsresorts.com; reservations.dreIm@dreamsresorts.com; a_gerencia.d dreamsresorts.com; calidad.dreIm@dreamsresorts.com
HILTON GARDEN INN LIBERIA AIRPORT	https://www.hiltonhotels.com/	nellyquiros@gmail.com; jmonge@enjoygroup.net; asegura@enjoyhotels.net; vicente.alg hgicr.com
HOTEL RESORT FLOR DE ITABO	http://www.flordeitabo.com/eng/	info@flordeitabo.com; palminasrl@libero.it; floritabo13@gmail.com
HOTEL ANDAZ COSTA RICA PAPAGAYO	https://www.hyatt.com/en-US/hotel/costarica/andaz-costa-rica	maricarmen.acevedo@andaz.com
VELAS DE PAPAGAYO	https://www.nexdu.com/cr/liberia-g/empresa/velas-de-papagayo-9371	amiranda@dircos.co.cr
SANTA ELENA LODGE	https://www.facebook.com/santaelenalodge/	santaelenahotel@gmail.com
POSADA LLANOS DE CORTÉS	https://llanosdelcortes.com/	info@llanosdelcortes.com
HOTEL GEORGI	https://www.facebook.com/Hotel-Georgi-CR-383120658509134	jblancoc07@hotmail.com
RÍO PERDIDO	https://www.rioperdido.com/	reservations@rioperdido.com
POSADA DE TURISMO RURAL LAS HORNILLAS	https://hornillas.com/?lang=es	manvolcano@hotmail.com
HOTEL CASA DEL VIENTO	https://casadelvientocr.com/website	

	Telephone
dge.com;	22000346, 26655912
	26720112
	25656007, 26656037, 26656007, 26662487
	26701410
	26812300
	40351416, 88392810
	26671213
agayore-	26720121, 26720122
	2//00202 2//0/050
	26699393, 26696050 26691388
	22064803, 22064832 26902900, 22565693, 26668075, 24422818
om	26974400, 2672000
	26700494, 26700190
urseasons.	26960000, 26960008
u15cu50115.	2070000,20700000
drelm@	26902400
algarra@	26908800, 26908820
	2/700002 2/700420 2/70041
	26700292, 26700438, 26700011 26904674, 83099699
	22232508
	2679 1038
	8521 5000
	8819 0766
	2673-3600
	26731918, 88399769
	2679-8060





The Daniel Oduber Quirós International Airport (IATA: LIR, ICAO: MRLB) is located in the northwestern part of the province of Guanacaste, 13 km west of the city of Liberia and 15 km from the most popular tourist beaches of Costa Rica.

It is the second-largest airport in the country and the sixth-busiest in Central America.

It serves especially as a tourist center for those visiting the Pacific coast and western Costa Rica. The airport is named after Daniel Oduber Quirós, who served as president of Costa Rica from 1974 to 1978.

The primary reason for its importance lies in its strategic location serving the tourism development hub of the Gulf of Papagayo and the cozy beaches of the Nicoya Peninsula. This airfield is the fastest way to reach tourist sites such as Tamarindo, Playa Negra, Gulf of Papagayo, Mal Pais, Playa Flamingo, Playa Sámara, Monteverde, Arenal Volcano and Las Baulas National Marine Park.

<u>Return to map</u>

Secondly, its importance is due to the fact that the weather conditions in the Liberia area are more favorable than those of Alajuela in terms of rainfall intensity and visibility, which is why it is usually an alternate airport for Juan Santamaría.

FOR MORE INFORMATION

- Obaniel Oduber Quirós International Airport,
- Liberia. Guanacaste, Costa Rica
- **G** Telephone: (+506) 2666 9600
- 📀 Web page: www.dgac.go.cr



### **International Airport**



# HUMDBACK Whales in Costa Rica

Costa Rica's Bahía Ballena, Isla del Caño Biological Reserve and Bahía Drake are some of the best places on the planet to catch a glimpse of the humpback whale. These sites are located in the northern and southern Pacific coast of our country. According to National Geographic, Ballena Marine National Park is one of the 10 best places to spot humpback whales. The Guanacaste coast is great as well!

Regardless of whether you're relying on patience or luck, watching humpback whales and their calves jumping and performing acrobatic feats in the ocean is something we should all see at some point in our lives.

Humpback whales travel long distances from their feeding areas in cooler waters, including the polar oceans, to their breeding areas in the warm waters of Costa Rica.

These giants remain in Costa Rica for a total of 10 months per year, with groups coming from different hemispheres in each half of the year. This gives the country the longest humpback whale watching season in the world, thanks to the presence of whales from the northern and southern hemispheres.

#### **Characteristics of the species**

Humpback whales (Megaptera novaeangliae) are marine mammals belonging to the rorgual family (Balaenopteridae) of the suborder Mysticeti (baleen whales) and the Cetacea order, which includes whales, orcas and dolphins).

The name "humpback" is due to its distinctive short, stout dorsal fin. Its Spanish name, ballena jorobada comes from joroba, the Spanish word for "hump".

The scientific name, Megaptera is a compound word consisting of the greek words mega, large and ptera, fin: a reference to the animal's massive pectoral fins, which can reach up to one third of its body length, around 5 meters.

#### Northern Hemisphere Population

From their feeding areas on the southern Pacific coast of Canada and the entire western coast of the United States, humpback whales migrate to their breeding areas in southern Mexico and throughout Central America. In Costa Rica, they congregate in specific areas (see list on the right of the poster) of the northern and southern Pacific.

#### **December-April (dry season)**

The whales that migrate from the northern hemisphere arrive during this period, traveling an average of 5,200 km on their way here and the same amount back to their feeding areas.


#### **Southern Hemisphere Population**

From their feeding areas around the Antarctic Peninsula and southern Chile, humpback whales migrate to their calving sites in northern South America, Panama and Costa Rica. In our country, the whales congregate in certain sites in the southern and (to a lesser extent) northern Pacific coast.

The whales that migrate from the southern hemisphere arrive during this period, traveling an average of 8,400 km on their way here and the same amount back to their feeding areas. This is the longest permanent

July-November (rainy season)

migratory route of any mammal!



• Puerto Jiménez

Playa Zancudo

Golfo de Nicoya

• Isla del Caño por Sierpe

• Isla del Caño por Bahía

• Cabuya

Drake

- Sámara Cóbano
- Jacó
- Quepos
- Herradura
- Dominicalito
- Bahía Rincón

- Tambor
- Curú
- Paquera
- Puntarenas • Isla Tortuga
- Sierpe

#### WHERE THEY COME FROM

Migratory movements are part of most whales' annual lifecycle: they spend the summer in their feeding grounds (high latitudes) and migrate to tropical waters (low latitudes) in the winter to reproduce and raise their calves.

#### Northern Hemisphere

Washingto

Oregón California

5.000 km.

**Sightings in Costa Rica** 



Golfo Dulce

Antarctic Peninsula 8.000 km.

Southern Hemispher

m

**Females** reach lengths of 0

> longer than males at 14 m

Calves weigh between 8

> tons when they are born. By the beginning of their second year, they leave their mother's side. By this time, they measure about 9 meters in length.

#### What do they do?

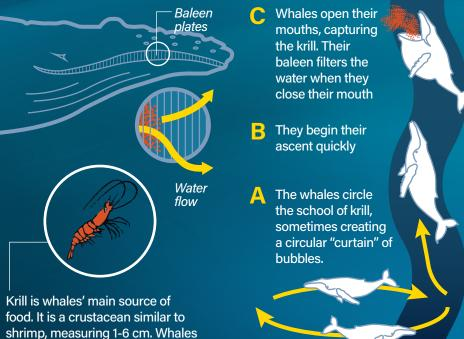






#### **FEEDING:**

Humpback whales possess between 270 and 440 grayish-black baleen plates on each side of the jaw, measuring 70 to 100 cm in length, which allow them to filter out water in order to obtain their food of krill and small fish.



### Both sexes have a genital slit, which contains the penis in males and the vagina in females.

**Sex of whales** 



#### **SEXUALITY**

Sexual maturity is reached between 6 and 11 years, at a size of between 12 and 14 m. The reproduction period lasts for a period of 4-5 months.

#### **MOVEMENTS ON THE SURFACE**

can eat **1,400 kg** in a single day.

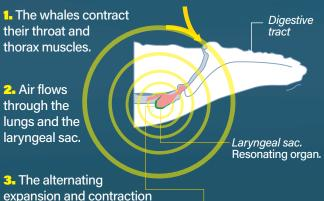


#### **BREATHING:**

Whales breathe through their blowhole (nasal orifices) situated in the upper part of their heads. They open and close their nasal passages in order to hold their breath underwater for up to 45 minutes. Under normal conditions, whales breathe every 3-9 minutes.

#### SONGS:

Male humpback whales emit long-lasting sounds called songs during the reproduction period. These can last from 10 to 15 minutes and can be interpreted after a few minutes or repeated continuously for up to 22 hours.



#### of these organs take air through the U of the larynx (in green), making it vibrate and produce the sound.

#### **HOW ARE THEY BORN?**








first breath, the calf is surface by its mother.





### **Ballena Marine National Park**

To protect this valuable site, the government of Costa Rica created Ballena Marine National Park (PNMB) as a sanctuary for these and other marine species including pantropical spotted dolphins, bottlenose dolphins, manta rays, clownfish and mackerel. Isla Ballena is also an important nesting site of the American white ibis. The bird species found in the park also include frigatebirds and the brown booby.

The PNMB is the first Costa Rican protected area created exclusively for its marine resources. It is also the first marine park in Central America (UCR-FUNDEVI 1995/SINAC) and is the eighth-best site for whale watching in the world, according to National Geographic. Links:

www.sinac.go.cr

**www.youtube.com** 

The Costa Rican Tourism Board thanks the biologists Javier Rodríguez, Frank Garita and Alberto Villarreal for their contributions to the content and reviewing process for this infographic on humpback whales. Thanks also go to Marjorie Solis, Jorge Duarte and Ruth Alfaro for their contributions to the content of this infographic.

Coordination and production: Mario B. Badilla Jara Design and layout: Floria Leiva Pacheco. Illustrations: Alexander Salazar



#### SIZE TO SCALE:

Blue whale

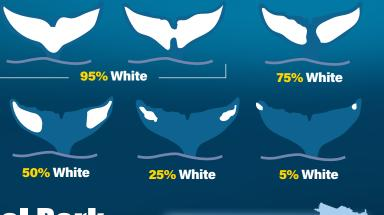
Southern right whale 16 m Humpback Pygmy right whale 6 m



#### **IDENTIFICATION**

Humpback whales can be identified by means of the white marks and the unique pattern of the jagged trailing edge of their tails. This does not change from birth, and allows the identification of individuals. They serve as the whales' "fingerprints" and help to classify whales within a group.

**28 m** 





A production of the Tourism Development Department, Planning and Development Office, Costa Rican Tourism Board.

Reproduction in part or in full of this publication in any way is prohibited without the express written authorization of the Costa Rican Tourism Board. Any form of unauthorized use will be prosecuted on the basis of the intellectual property rights under Law 6683, the Law on Copyright and Associated Rights. Rights reserved in accordance with the above law. Costa Rican Tourism Board San José, Costa Rica 2021. Copyright 2021



#### SANTA ROSA COSTA RICA SANTA ROSA NATIONAL BIRD WATCHING ROUTE Los Andes **COSTA RICA** a Cruz Sta. Cecilia Golfo Sta. Elena Guanacaste National Park Santa Rosa National Park Quebrada Grande Santa Rosa Playa Naranjo Curubandé Main bird watching snot Liber Secondary bird watching spot Main towns Protected areas network Main bird watching sites Santa Rosa National Park • Rincón de la Vieja National Park • Bahía Junguillal Wildlife National Refuge • Isla Bolaños Wildlife National Refuge • Iguanita Wildlife National Refuge Herpethoteres cachinnans / Guaco Horizontes Forest Experimental Station Photo: Donovan Alvarez Sector San Cristóbal



#### Nearby local communities

• Cuajiniguil • Bahía Salinas • Sonzapote • Los Andes • Brasilia • Junquillal Refuge • Playa Soley • Tierra Madre Reserve • Argendora • Playa Rajada • Punta Blanca • Isla Bolaños • Playa Naranjo • La Cruz • El Jobo • Tempatal • Puerto Soley • Santa Cecilia

Playa Naranjo



the heart of the Guanacaste Conservation Area (ACG), which was declared a World Heritage Site by UNESCO in **1999**. It is located in northwestern Costa Rica, and includes Santa Rosa National Park, Rincón de la Vieja National Park, Iguanita Wildlife Refuge, Isla Bolaños Wildlife Refuge, Bahía Junguillal Wildlife Refuge and the Horizontes Forest Experimental Station.

The ACG contains four of the five main ecosystems of the tropics: marine/coastal, dry forest, cloud forest and rainforest, representing the only area in the New World to harbor such a diversity of ecosystems.

Return to map



3 National Parks

6 Wild Protected



Its location on the continental divide and the parks of the Guanacaste Conservation Area make this node a **very popular** site for birdwatching (with a strong Pacific influence, but also Caribbean species).

The avifauna is well represented

in the area with more than 500 species. Some of the most iconic birds are the white-throated magpie-jay (Calocitta formosa), the orange-fronted parakeet (Aratinga canicularis), the turguoise-browed motmot (Eumomota superciliosa), the scaly breasted hummingbird (Phaeochroa cuvierii), and the gray-cowled wood rail (Aramides cajanea). The extraordinary white-throated magpie-jay (Calocitta formosa) and the turquoise-browed **motmot** (Eumomota superciliosa) are two conspicuous and beautiful birds that exclusively live in the dry forest.





114

### Rincón de la Vieja National Park

+70<sup>Bird</sup>species Volcanic peaks extend over a mountain range with rivers that flow into the Pacific and the Caribbean, with the result that a wide variety of bird species find the conditions they need to survive. The sectors of Las Pailas and Santa María are the most suitable for birdwatching and one of the best destinations for hiking enthusiasts.

#### Santa Rosa **National Park**



**Tropical Dry Forest.** Dry season: From December to Mav



+400

Ŕ

This forest provides a habitat for a wide variety of wildlife including birds such as great curassows, magpies, toucans, ospreys, and more. Mammals include jaguars, pumas, tapirs, deer and peccaries. The area's reptiles include the hawksbill, leatherback, green and olive ridley sea turtles.

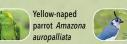
Casona de Santa Rosa Historical Museum, where the Battle of Santa Rosa took place in 1856.

#### **Bahía Junguillal** National Wildlife Refuge

Most common birds:















about 33 km from Liberia and borders

Located within the city of La Cruz in

Guanacaste, Costa Rica, the refuge is



National Wildlife Refuge

Iguanita Protects biodiversity, marine and cultural resources, in addition to providing opportunities for research, protection, education and low-impact social tourism. The predominant forest type is dry tropical forest with patches of transition to humid forest.



Isla Bolaños The island is a key nesting site for frigatebirds, brown pelicans, oystercatchers and others. This natural area plays an important role in the conservation of seabird colonies.







### **BIRD WATCHING IN Costa Rica**

For national and international birdwatchers, Costa Rica is one of the most important tourist destinations in the world. A country with a small territory of 51,100 km<sup>2</sup> of land area (0.03% of the world's surface) and 589,000 km<sup>2</sup> of territorial sea, it has an avifauna with more than 900 species that surpasses all of Europe. Costa Rica is possibly the country with the most bird species and habitat types in the world in relation to the size of its territory.

The diversity of birds is divided into four ornithological provinces: Highlands, Caribbean Slope, North Pacific and South Pacific. Including Cocos Island and its territorial waters.

The country has developed the National Bird Route which is composed of 12 nodes or main birding sites, involving 7 National Parks, 1 National Wildlife Refuge, private reserves and surrounding communities, distributed practically throughout the country and differentiated into 4 Bird Zones: Tropical Dry Forest, Highlands, Caribbean Tropical Rainforest and South Pacific Tropical Rainforest. All of them with a high diversity of bird species that is complemented by the culture, rurality and local communities that are integrated into this route.

#### Credits

their collaboration in the creation of the Palo Verde Infographic Coordination and production: Mario B. Badilla Jara. Santos Molina (Costa Rican Tourism Board). Carrillo Espinoza.

Photos: Laurens A. Hidalgo, Naturalist & Birding Wildlife Photographer Tour Guide. Donovan Alvarez Design and layout: Floria Leiva Pacheco

al Birdwatching Route.

above law. Costa Rican Tourism Board San José, Costa Rica 2023. Copyright 2023.



The Costa Rican Tourism Board thanks the National System of Conservation Areas, tour guides, businesses and individuals for

Working Group: Mario Badilla, Luis Humberto Elizondo, Pablo González (maps), Rafael Soto, Rodolfo Lizano, Ruth Alfaro and

Consulting: Pablo Camacho, Luis Humberto Elizondo, Luis Alexander García Ugalde, Christian Zúñiga Gutiérrez, Juan Carlos

A production of the Tourism Development Department, Planning and Development Office, Costa Rican Tourism Board, Nation-

Reproduction in part or in full of this publication in any way is prohibited without the express written authorization of the Costa Rican Tourism Board. Any form of unauthorized use will be prosecuted on the basis of the provisions of the INTELLECTUAL PROPERTY RIGHTS under LAW NO. 6683, the Law on Copyright and Associated Rights. Rights reserved in accordance with the



In memoriam de **Francisco Esquivel Espinoza**, without whose collaboration and dedication this Northern Guanacaste Cultural Tourist Guide would never have been written.

#### Credits

The Costa Rican Tourism Board thanks the Municipalities of Bagaces, Cañas, Carrillo, Liberia and La Cruz, the Ministry of Culture and Youth, Guanacaste Conservation Area, Rebeca Álvarez of CATURGUA, the Federation of Municipalities of Guanacaste, the Ministry of Environment and Energy, Pablo Guevara of the Chamber of Commerce and Tourism of Cañas, Celia Arredondo of the Liberian Chamber of Tourism CALITUR, Mario Avendaño, the Chamber of Tourism CALITUR, Randy Rockbrand of the Chamber of Ecological Tourism of Bagaces, Manuel Alan Fonseca of the La Cruz Chamber of Tourism CALITUR, Mario Avendaño, the Chamber of Tourism CALITUR, Randy Rockbrand of the Chamber of Ecological Tourism of Bagaces, Manuel Alan Fonseca of the La Cruz Chamber of Tourism Chreneurs, Marina Peña from Asodetour La Cruz, Gretel Vega from the La Cruz Coastal Tourism Corridor, Esmeralda Espinoza from Agencia Swiss Travel, Yessenia Lara from North Pacific Adventures, Minor Lara from Diving Center Cuajiniquil, Yeudy Morera Pizarro, Wild World Wonders Tour and Transfers, Enrique López-Argendora, Costakite, Blue Dream, Kitesurfing, Finca Primavera, Diving Center Cuajiniquil, Snorkeling Cuajiniquil, Wild World Wonders Tour and Transfers, Evelyn González of COSTARICADMC, Slavica, Adrien Baeyens-Tierra Madre Ecolodge, Best Tours Costa Rica. Also, many thanks to Fabio Vega, Marianna Badilla, Ricardo Mora, Henry Wong, Leslie Vagas, Donovan Alvarez, Pablo Miranda, Javier Rodríguez and Frank Garita, Albeto Villareal, Katia Montero, Alejandro Masís Cuevillas, Luis Alexander García Ugalde, Christian Zúñiga Gutiérrez, Juan Carlos Carrillo Espinoza and to the companies and individuals for their collaboration in the development of the Northern Guanacaste Cultural and Tourism Guide.

Administration, planning and review: Ruth Alfaro Rojas Coordination and production: Mario B. Badilla Jara. Design and layout: Floria Leiva Pacheco.

#### Chambers of Tourism:

 Pablo Guevara
 Cañas Chamber of Commerce and Tourism

 Mario Avendaño
 Chamber of Tourism Calitur

 Manuel Alan Fonsea
 La Cruz Chamber of Tourism Entrepreneurs

 Marina Peña
 Asodetour La Cruz

Workgroup: Loida Pretiz, Vera Vargas, (Ministerio de Cultura y Juventud).

Ruth Alfaro, Emilia González, Marlene Herrera, Pablo González and Antonio Farah (maps), Francisco Esquivel and Mario Badilla Jara (Costa Rica Tourism Board).

Celia Arredondo Liberian Chamber of Tourism Calitur Randy Rockbrand Chamber of Ecological Tourism of Bagaces Rebeca Alvarez Caturgua Esmeralda Espinoza Swiss Travel Agency Guanacaste

#### Photos:

Regarding the photographs of the North Guanacaste Cultural Tourist Guide, we appreciate the contribution of the images to the following people and companies: protected areas

1-Roberto Ramos, protected areas photography

2-Photographs of the tours and activities managed by the following agencies and hotels: Proyecto Eco-Turístico Cataratas Llanos del Cortés The Congo Trail Canopy Tours El Viejo Wetlands Hacienda El Roble And Adventure Center Vandara Hot Springs And Adventure Rio Perdido & Thermal River Hacienda El Cenizaro Tours & Adventures Diamante Eco Adventure Park Ponderosa Adventure Park Limitada **Cuajiniquil Tours** Actividad Recreativa Acuática Safari Costa Rica Y Aqualord Gosouth Adventure Scuba Caribe El Refugio Nacazcol Ecotours Jet Ski Jireh Blue Dream Adventure Catamarán Ocean Tours Actividad Recreativa Acuática North Pacific Adventures Adventure Air Helicopters

Agencia de Viajes San Rafael Tours And Transfer Agencia de Viajes Receptiva Costa Rica Dmc Tours Agencia de Viajes Witch's Rock Canopy Tours Agencia de Viajes Receptiva Senderos Los Tres Monos Buena Vista del Rincón Eco Adventure Park, Hotel & Spa Tico Tours Agencia de Viajes Avispas Adventures Agencia de Viajes Catours Agencia de Viajes Emisora Mardigi Tours Agencia de Viajes Costa Rica Unique Transfers & Tours Agencia de Viajes Receptiva Plus Papagayo Tours And Transfers Guanacaste Tours & Transfers Agencia de Viajes Emisora Nexus Tours Agencia de Viajes Receptiva Tenorio Adventures Agencia de Viajes Receptiva Olympus Tours Costa Rica Agencia de Viajes Receptiva Origen Extraordinary Escapes Agencia de Viajes Receptiva Tropical Comfort Tours S.A. Blue Marlin Agencia de Viajes Deluxe Traval Agency Agencia de Viajes Natural Discovery Costa Rica Agencia de Viajes Trans Miratours Agencia de Viajes Amstar Dgt Costa Rica

Outdoor Explorer Cr Posada De Turismo Rural Las Hornillas Hotel Y Villas Nacazcol Hotel Coco Palms Hotel Occidental Grand Papagavo Planet Hollywood Resort Costa Rica Casa Conde Beach Front Hotel Hotel Mangroove Hotel Papagayo Golden Palms Resort Posada de Turismo Rural Tierra Madre Hacienda Y Restaurante Hacienda La Pacifica Hacienda Guachipelin Hotel Secrets Papagayo Four Seasons Resort Costa Rica Hotel Dreams Las Mareas Hotel Andaz Costa Rica Papagayo

3-Beach photos. GOPLAYA.

4-Information QUE BUEN LUGAR https://guebuenlugar.com/







atuba





















